

Environmental Imaging Solutions

Digital Aerial Wildlife Survey of BOEM Lease Area OCS-A 520 Monthly Report: December 2019

Equinor Wind US

APEM Ref: P00004197

Issued October 2020

Abigail Goulding, Matthew Arundale, Simon Warford, Julia Robinson Willmott, Laura Jervis

•	
Client:	Scott Lundin, Dave Phillips
Address:	Equinor Wind US 1 Lincoln Street Boston Massachusetts 02111
Project reference:	P00004197
Date of issue:	October 2020
Project Director:	Stuart Clough
Project Manager:	Laura Jervis
Key Contributors:	Simon Warford, Abigail Goulding, Matthew Arundale, Julia Robinson-Willmott (Normandeau Associates)

APEM, Inc. 2603 NW 13th Street #402 Gainesville Florida FL 32609

Tel: (352) 559-9155

Document number of the corporation: P15000019267

Normandeau-APEM (2020). Digital Aerial Wildlife Surveys of BOEM Lease Area OCS-A 520: December 2019. Scientific Monthly Report P00004197-01. Equinor Wind US, 10/15/2020, v2.2 Final, 8 pp.

Revision and Amendment Register

Version Number	Date	Section(s)	Page(s)	Summary of Changes	Approved by
1.0	03/12/2020	All	All	Creation	AG
1.1	03/18/2020	All	All	Amendments following internal review	LJ
2.0	05/28/2020	All	All	Amendments following client review	MA
2.1	05/29/2020	All	All	Amendments following client review	LJ
2.2 Final	10/15/2020	All	All	Quality control and formatting	МА

Contents

1.	Executive Summary				
2.	. Introduction				
3.	3. Summary of Survey				
4.	Abu	ndar	nce and Distribution	4	
4.	.1	Spec	sies Abundance	4	
4.	.2	Spat	ial Distribution	4	
5.	Ship	ping	Observations	6	
Арр	endix	(I	Species List	7	
Арр	endix		Example 'Snags' from the Survey	8	

List of Figures

3
•

List of Tables

- Table 1
 Total number of individuals of birds recorded during the December 2019 survey of the Lease Area OCS-A 0520 WEA plus 2 km / 4 km irregular buffer.

 4
 4
- Table 2Total number of individuals of marine mammals and other fauna recorded
during the December 2019 survey of the Lease Area OCS-A 0520 WEA plus
2 km / 4 km irregular buffer4

1. Executive Summary

- A digital aerial wildlife survey of the Bureau of Ocean Energy Management (BOEM) Lease Area Outer Continental Shelf – Atlantic (OCS-A) 0520, off the Massachusetts coast was conducted on December 7th, 2019 using APEM Inc.'s high-resolution camera system to capture digital still imagery.
- Images collected have been analyzed by APEM Inc. (hereafter referred to as APEM) and quality assured by Normandeau Associates (hereafter referred to as Normandeau). Raw counts of all species and incidental observations recorded during the December 2019 survey are presented here.
- A total of 147 birds were recorded in the December 2019 survey area. The most abundant group recorded was fulmars (n=35), followed by waterfowl (n=32); auks (n=28); gannets (n=28); gulls (n=13); and loons (n=11).
- A total of 64 birds (44%) were recorded in flight during the survey. These consisted of: northern fulmar (n=34); razorbill (n=9); black-legged kittiwake (n=6); northern gannet (n=5); great black-backed gull (n=4); herring gull (n=2); red-throated loon (n=2); and murre / razorbill (n=2). There were 83 birds (56%) recorded as sitting.
- A total of 51 marine mammals were recorded, consisting of: common dolphin (n=26); unidentified dolphin sp. (n=9); unidentified seal sp. (n=9); harbor porpoise (n=3); unidentified marine mammal sp. (n=3); and common / white-sided dolphin (n=1).
- No turtles, sharks, or rays were recorded during the December 2019 survey.
- No recorded species are Listed species (Federally or State Listed as Threatened or Endangered).



2. Introduction

APEM and Normandeau were contracted by Equinor Wind US to provide a full year of digital aerial wildlife surveys of the Massachusetts Lease Area OCS-A 0520. Surveys will be carried out on a monthly basis from December 2019 through November 2020, except for April, May, August and September, when two surveys per month shall be carried out in order to coincide with potential use of the area by roseate tern (*Sterna dougallii*).

The aims and objectives of the work are to assess the abundance and distribution of birds, marine mammals, sharks, rays, and turtles present in the Lease Area OCS-A 0520 over the course of a full year. The surveys will provide the baseline information required for conducting impact assessments and are consistent with the survey guidelines for providing avian, marine mammal, and sea turtle information for renewable energy development on the OCS (BOEM 2017 and 2019).

The Survey Area referred to herein is comprised of the Lease Area OCS-A 0520, plus a 2 km (*c*. 1 NM) buffer surrounding it with an approximately 4 km (*c*. 2 NM) buffer towards the northeast end.

Images were captured using a grid-based survey design with a 1.5 cm ground sampling distance (GSD). Images were analyzed by APEM and quality assurance was undertaken by Normandeau. This report describes the results of the December 2019 survey.

3. Summary of Survey

The survey was undertaken on December 7th, 2019 from 18:36 to 20:37 (UTC). Data collected were 1.5 cm GSD digital still images using a GPS-linked bespoke flight management system to ensure the tracks were flown with a high degree of accuracy.

The digital aerial survey captured images along nine lines spaced approximately 1.9 km across-track and 0.5 km along-track between image nodes within the survey area (**Figure 1**). Coverage of images analyzed was calculated to be approximately 10% of the survey area.

On the 7th December 2019, the cloud cover was recorded as 10-80% (few to mostly), visibility was greater than 10 km (6.2 miles), and no precipitation was recorded. Wind speed was recorded as 10 knots from a westerly direction. The outside air temperature at the survey altitude was recorded as 29 to 31°F. The sea state was 2-3 (smooth to moderate) and the water turbidity was 2 (moderately turbid). The survey was conducted at an altitude of approximately 1,350 ft at a speed of approximately 120 knots.

No health and safety issues were reported during the survey.

APEM analyzed the images to enumerate birds to species level, and to enumerate any other non-avian marine fauna. Normandeau provided quality assurance (QA) of the data to check for missed animals in 10% of images recorded as empty and quality assured 20% of the bird species identification undertaken by APEM (and 100% of Listed species). Normandeau also identified 100% of the species of non-avian marine fauna including marine mammals, sharks, rays, and turtles. Birds and marine fauna identified from the images were 'snagged' (i.e. located within the images) and categorized to species when possible; otherwise to the species grouping.

Data reported are raw counts of animals that have not yet been subject to extrapolation for population estimates. Design-based population estimates will be provided in the annual report.



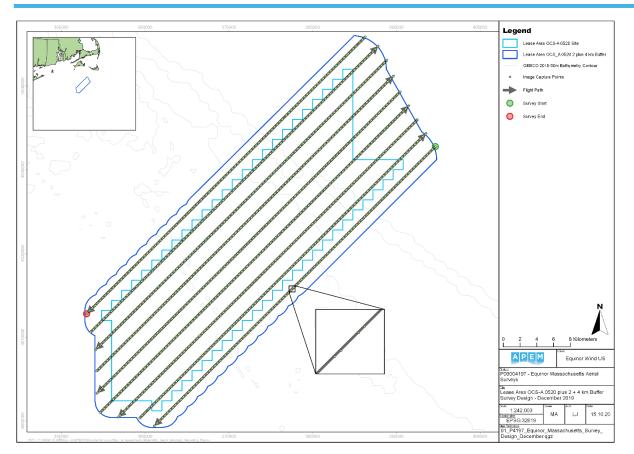


Figure 1 Survey design of Lease Area OCS-A 0520 plus 2 km / 4 km buffer



4. Abundance and Distribution

4.1 Species Abundance

The numbers of marine wildlife species recorded during the December 2019 survey are presented in **Table 1** and **Table 2**. Species scientific names are provided in Appendix I. Example individuals recorded during the surveys are provided in Appendix II.

Table 1Total number of individuals of birds recorded during the December 2019 survey of
the Lease Area OCS-A 0520 WEA plus 2 km / 4 km irregular buffer

Group	Species	Flying	Sitting	Total
Waterfowl	Scoter sp. – unidentified	0	32	32
Loon	Red-throated Loon	2	8	10
Loon	Common Loon	0	1	1
Fulmar	Northern Fulmar	34	1	35
Gannet	Northern Gannet	5	23	28
	Black-legged Kittiwake	6	0	6
	Small Gull sp. – unidentified	0	1	1
Gull	Great Black-backed Gull	4	0	4
	Herring Gull	2	0	2
Auk	Common / Thick-billed Murre	0	1	1
	Razorbill	9	12	21
	Murre* / Razorbill	2	3	5
	Atlantic Puffin	0	1	1
Total Birds		64	83	147

*Murre refers to either Common or Thick-billed Murre

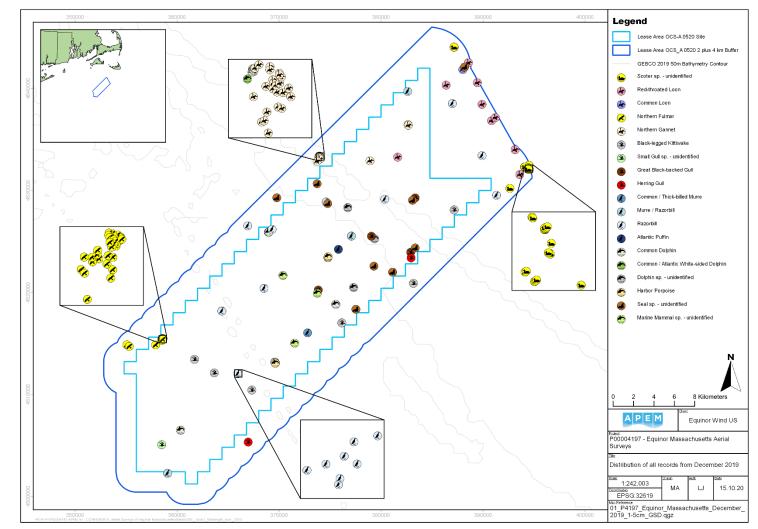
Table 2Total number of individuals of marine mammals and other fauna recorded during
the December 2019 survey of the Lease Area OCS-A 0520 WEA plus 2 km / 4 km
irregular buffer

Group	Species	Submerged	Surfacing	Total
	Common Dolphin	24	2	26
	Common / Atlantic White-sided Dolphin	0	1	1
Marina Mammal	Dolphin sp. – unidentified	9	0	9
Marine Mammal	Harbor Porpoise	2	1	3
	Seal sp. – unidentified	2	7	9
	Marine Mammal sp. – unidentified	2	1	3
Total		39	12	51

4.2 Spatial Distribution

Figure 2 shows the location of all species recorded throughout the Survey Area.







Note: Individuals may appear to overlap if they are in close proximity to each other.

Page 5



5. Shipping Observations


No vessels were recorded visually from the aircraft or in the imagery during the December 2019 survey.



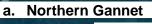
Common Name	Scientific Name	Family	Class
Red-throated Loon	Gavia stellata	Gaviidae	Aves
Common Loon	Gavia immer	Gaviidae	Aves
Northern Fulmar	Fulmarus glacialis	Procellariidae	Aves
Northern Gannet	Morus bassanus	Sulidae	Aves
Black-legged Kittiwake	Rissa tridactyla	Laridae	Aves
Great Black-backed Gull	Larus marinus	Laridae	Aves
Herring Gull	Larus smithsonianus	Laridae	Aves
Thick-billed Murre	Uria lomvia	Alcidae	Aves
Common Murre	Uria aalge	Alcidae	Aves
Razorbill	Alca torda	Alcidae	Aves
Atlantic Puffin	Fratercula arctica	Alcidae	Aves
Common Dolphin	Delphinus delphis	Delphinidae	Mammalia
Atlantic White-sided Dolphin	Lagenorhynchus acutus	Delphinidae	Mammalia
Harbor Porpoise	Phocoena phocoena	Phocoenidae	Mammalia

Appendix I Species List





Appendix II Example 'Snags' from the Survey





c. Red-throated Loon




e. Common Dolphin



b. Great Black-backed Gull





f. Seal sp. - unidentified

