

Environmental Imaging Solutions

Year 2 Digital Aerial Wildlife Survey of BOEM Lease Area OCS-A 520

Monthly Report (Year 2): May I 2021

Equinor Wind US

APEM Ref: P00005432

Issued September 2021

Client: Scott Lundin

Address: Equinor Wind US

1 Lincoln Street

Boston

Massachusetts

02111

Project reference: P00005432

Date of issue: September 2021

Project Director: Gillian Sutherland

Project Manager: Laura Jervis

Key Contributors: Matthew Arundale, Simon Warford, Saskia Bloor, Beth

Goddard Julia Robinson-Willmott (Normandeau

Associates)

APEM, Inc. 2603 NW 13th Street #402 Gainesville Florida FL 32609

Tel: (352) 559-9155

Document number of the corporation: P15000019267

Normandeau-APEM (2021). Digital Aerial Wildlife Surveys of BOEM Lease Area OCS-A 520: May I 2021. Scientific Monthly Report P00005432-04. Equinor Wind US, 09/08/2021, v1.1 Draft, 9 pp.

Revision and Amendment Register

Version Number	Date	Section(s)	Page(s)	Summary of Changes	Approved by
1.0	09/07/2021	All	All	Creation	SB
1.1	09/08/2021	All	All	Internal Review	BG

Contents

1. Executive Summary1
2. Introduction
3. Summary of Survey
4. Abundance and Distribution
4.1 Species Abundance4
4.2 Spatial Distribution
5. Shipping Observations
Appendix I Species List
Appendix II Example 'Snags' from the Survey
List of Figures
Figure 1 Survey design of Lease Area OCS-A 0520 plus 2 km / 4 km buffer
Figure 2 Distribution of all records from the May I 2021 survey of Lease Area OCS-A 0520 plus 2 km / 4 km irregular buffer
List of Tables
Table 1 Total number of individuals of birds recorded during the May I 2021 survey of the Lease Area OCS-A 0520 WEA plus 2 km / 4 km irregular buffer
Table 2 Total number of individuals of marine megafauna recorded during the May I 2021 survey of the Lease Area OCS-A 0520 WEA plus 2 km / 4 km irregular buffer5

1. Executive Summary

- A digital aerial wildlife survey of the Bureau of Ocean Energy Management (BOEM) Lease Area Outer Continental Shelf – Atlantic (OCS-A) 0520, off the Massachusetts coast was conducted on May 9th, 2021 using APEM Inc.'s high-resolution camera system to capture digital still imagery.
- Images collected have been analyzed by APEM Inc. (hereafter referred to as APEM) and quality assured by Normandeau Associates (hereafter referred to as Normandeau). Raw counts of all species and incidental observations recorded during the May I 2021 survey are presented here.
- A total of 68 birds were recorded in the May I 2021 Survey Area. The most abundant group recorded was loons (n=34), followed by gulls (n=13), tern (n=13), fulmar (n=4) and auks (n=4).
- A total of 22 birds (32%) were recorded in flight during the survey. These consisted of 'commic' / Forster's tern (n=6), Roseate tern (n=4), northern fulmar (n=4), Sterna tern species (n=3), herring gull (n=2), great black-baked gull (n=1), red-throated loon (n=1) and common / thick-billed murre (n=1). There were 46 birds (68%) recorded as sitting.
- A total of five marine mammals were recorded, all recorded as marine mammal species (n=5).
- One fish species was recorded during the survey, this was recorded as fish species (n=1). No sharks, or rays were recorded.
- Four Roseate terns (n=4) were recorded during the May I survey.



2. Introduction

APEM and Normandeau were contracted by Equinor Wind US to provide combined spring through fall digital aerial wildlife surveys of the Massachusetts Lease Area OCS-A 0520. This will comprise the second year of surveys following the initial Year 1 surveys undertaken from March 2020 to November 2021. Surveys will be carried out on a monthly basis from March 2021 through October 2021, except for April, May, August, and September, when two surveys per month shall be carried out in order to coincide with potential use of the area by roseate tern (*Sterna dougallii*).

The aims and objectives of the work are to assess the abundance and distribution of birds, marine mammals, sharks, rays, and turtles present in the Lease Area OCS-A 0520 over the course of the spring to fall period. The surveys will provide the baseline information required for conducting impact assessments and are consistent with the survey guidelines for providing avian, marine mammal, and sea turtle information for renewable energy development on the OCS (BOEM 2017 and 2019).

The Survey Area referred to herein is comprised of the Lease Area OCS-A 0520, plus a 2 km (c. 1 NM) buffer surrounding it with an approximately 4 km (c. 2 NM) buffer towards the northeast end.

Images were captured using a grid-based survey design with a 1.5 cm ground sampling distance (GSD). Images were analyzed by APEM and quality assurance was undertaken by Normandeau. This report describes the results of the May I 2021 survey.

3. Summary of Survey

The survey was undertaken on May 9th, 2021 from 13:36 to 15:39 (UTC). Data collected were 1.5 cm GSD digital still images using a GPS-linked bespoke flight management system to ensure the tracks were flown with a high degree of accuracy.

The digital aerial survey captured images along nine lines spaced approximately 1.9 km across-track and 0.5 km along-track between image nodes within the survey area (**Figure 1**). Coverage of images analyzed was calculated to be approximately 10% of the survey area.

On May 9th, 2021, the cloud cover was recorded as 5-40% (few to scattered), visibility was greater than 10 km (6.2 miles), and no precipitation was recorded. Wind speed was recorded as 15-20 knots from a south westerly to westerly direction. The outside air temperature at the survey altitude was recorded as 49-50°F. The sea state was 1-2 (calm / rippled - smooth), and the water turbidity was 1 (slightly turbid). The survey was conducted at an altitude of approximately 1,360 ft at a speed of approximately 150 knots.

No health and safety issues were reported during the survey.

APEM analyzed the images to enumerate birds to species level, and to enumerate any other non-avian marine fauna. Normandeau provided quality assurance (QA) of the data to check for missed animals in 10% of images recorded as empty, and quality assured 20% of the bird species identification undertaken by APEM (and 100% of Listed species). Normandeau also identified 100% of the species of non-avian marine fauna including marine mammals, turtles, sharks, and rays. Birds and marine fauna identified from the images were 'snagged' (i.e. located within the images) and categorized to species when possible, otherwise to the species grouping.

Data reported are raw counts of animals that have not yet been subject to extrapolation for population estimates.



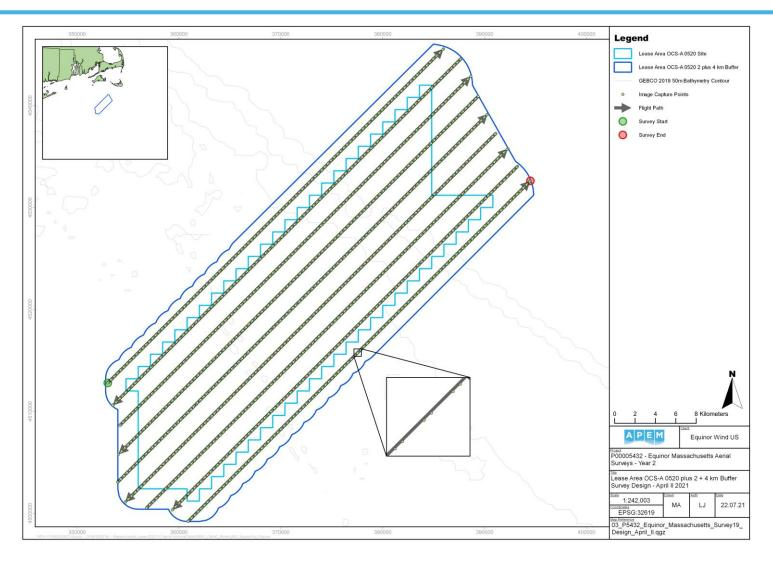


Figure 1 Survey design of Lease Area OCS-A 0520 plus 2 km / 4 km buffer

4. Abundance and Distribution

4.1 Species Abundance

The numbers of marine wildlife species recorded during the May I 2021 survey are presented in **Table 1** and **Table 2**. Species scientific names are provided in Appendix I. Example individuals recorded during the surveys are provided in Appendix II.

Table 1 Total number of individuals of birds recorded during the May I 2021 survey of the Lease Area OCS-A 0520 WEA plus 2 km / 4 km irregular buffer

Group	Species	Flying	Sitting	Total
	Roseate Tern	4	-	4
Tern	'Commic' / Forster's Tern ¹	6	-	6
	Sterna Tern species ²	3	-	3
Loon	Red-throated Loon	1	33	34
	Great Black-backed Gull	1	3	4
Gull	Herring Gull	2	6	8
	Small Gull species	-	1	1
Auk	Common / Thick-billed Murre	1	3	4
Fulmar	Northern Fulmar	4	-	4
Total Birds		22	46	<u>68</u>

¹Common tern / Artic tern (Sterna hirundo / Sterna paradisaea)

² Common tern / Artic tern / Roseate tern / Forster's tern (Sterna hirundo / Sterna paradisaea / Sterna dougallii / Sterna forsteri)

Table 2 Total number of individuals of marine megafauna recorded during the May I 2021 survey of the Lease Area OCS-A 0520 WEA plus 2 km / 4 km irregular buffer

Group	Species	Submerged	Surfacing	Total
Marine Mammal	Marine Mammal species	4	1	5
Fish	Fish species	1	-	1
Total		5	1	<u>6</u>

4.2 Spatial Distribution

Figure 2 shows the location of all species recorded throughout the Survey Area.

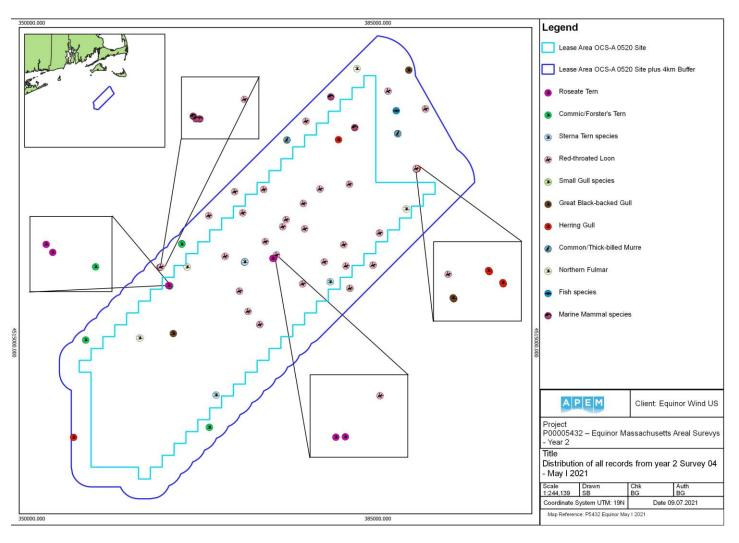


Figure 2 Distribution of all records from the May I 2021 survey of Lease Area OCS-A 0520 plus 2 km / 4 km irregular buffer

Note: Individuals may appear to overlap if they are in close proximity to each other.


5. Shipping Observations

During the May 9^{th} , 2021 survey, no vessels were recorded visually from the aircraft or in the imagery.

Appendix I Species List

Common Name	Scientific Name	Family	Class
Roseate Tern	Sterna dougallii	Laridae	Aves
Common Tern	Sterna hirundo	Laridae	Aves
Arctic Tern	Sterna paradisaea	Laridae	Aves
Red-throated Loon	Gavia stellata	Gaviidae	Aves
Great Black-backed Gull	Larus marinus	Laridae	Aves
Herring Gull	Larus smithsonianus	Laridae	Aves
Thick-billed Murre	Uria Iomvia	Alcidae	Aves
Common Murre	Uria aalge	Alcidae	Aves
Northern Fulmar	Fulmarus glacialis	Procellariidae	Aves

Appendix II Example 'Snags' from the Survey



a. Roseate Tern




b. Red-throated Loon




c. Great Black-backed Gull



d. Herring Gull



e. Northern Fulmar



f. Fish Species