



Deep Green Project EIA: Coordination

Operations survey report (Bibby Hydromap, 2015b)

Minesto AB

Assignment Number: L100194-S00

Document Number: L-100194-S00-REPT-015



Cheapside House, 138 Cheapside London, UK, EC2V 6BJ







Operations survey report (Bibby Hydromap, 2015b) L100194-S00

Client: Minesto AB

Document Type: Report

Document Number: L-100194-S00-REPT-015

A01	28/01/2016	Issued for Use	Bibby HydroMap	SG	JDM	
R01	02/12/2015	Issued for Review	Bibby HydroMap	AS (Cathies)	JL	-
Rev	Date	Description	Issued By	Checked By	Approved By	Client Approval





Deep Green Project - Holyhead Deep

Project and Export Cable Route – Offshore Survey

Volume 1 – Operations Report

Bibby HydroMap Project No: 2015-021

Date: September 2015

Prepared For	Xodus Group
Project Manager	Mike King (michael.king@bibbyhydromap.com)
Report Author	Aneka Hawkins, David Rider & Tom Davenport
Report Review and Authorisation	Gareth Stevens
Bibby HydroMap Project Reference	2015-021
Revision	01
Report Reference Code	REP-F-015-1



Services Warranty

Based upon an agreed contract ("Holyhead Deep") between Bibby HydroMap Limited ("Bibby HydroMap") and the client as named at the front of this report ("Xodus Group"), this report and all it contains, together with its associated works and services, has been designed solely to meet the requirements of the Contract.

If there are any changes in the circumstances for the use of this report, such as changes in site conditions, differing final objectives of the Client, or changes to legislation existing at the time the report was produced, then some or all of the results contained within may not be valid and Bibby HydroMap disclaims liability for such usage. In case of doubt, please consult Bibby HydroMap.

The survey results are based on an interpretation of the processed data sets only, as no ground-truthing information for the seabed sediments was available at time of reporting.

For the avoidance of doubt, Bibby HydroMap assumes no responsibility to any other party in respect of or arising out of or in connection with this document and/or its contents. Any reliance on this document and/or its contents by any other party is done so wholly at such other party's own risk.

Report Revisions

Revision Number	Date of Issue	Comments	
00	July 2015	For comment	
01	September 2015	Comments addressed	



Contents

1.	Introduction	1
1.1	Project Overview	1
1.2	Operational Summary	2
2.	Project Vessel, Personnel & Equipment	4
2.1	Survey Vessel	4
2.2	Project Personnel	5
2.3	Equipment List	6
3.	Acquired Data Quality	7
3.1	Bathymetry	7
3.1.1	Calculated Survey Error Budget	8
3.2	Side Scan Sonar	10
3.3	Magnetometer	10
3.4	Sub-Bottom Profiler	10
4.	Data Processing	11
4.1	Bathymetry	11
4.1.1	Vertical Reduction Methodology	11
4.1.2	Processing Methodology	11
4.1.3	Processed Quality Checks	12
4.1.4	Backscatter Data Processing	13
4.2	Side Scan Sonar	14
4.3	Magnetometer	15
4.4	Sub-Bottom Profiler	16
E	Health & Safety	10



Figures

Figure 1: Site Location Plan	1
Figure 2: IHO Standard Maximum Allowable TVU and THU	
Figure 3: Calculated Total Horizontal Uncertainty	9
Figure 4: Calculated Total Vertical Uncertainty	9
Figure 5: Gridded Standard Deviation per 1.0m x 1.0m Cell	12
Figure 6: Sounding Density per 1.0m x 1.0m Cell	13
Figure 7: Example Image from the Side Scan Sonar Mosaic	14
Figure 8: Example Image from the Side Scan Sonar Waterfall	15
Figure 9: Example Image from Magnetometer Grid	16
Figure 10: Example Pinger data from Seismic Waterfall showing a thin pocket of sediment	over
rockhead.	17



Tables

Table 1: Operational Summary Table	3
Table 2: Bibby HydroMap Survey Vessels	5
Table 3: Project Personnel	
Table 4: Equipment Utilisation	6
Table 5: Summary of Health & Safety measures	18



Appendices

Appendix 1: Mobilisation Report(s) including Vessel Offset Table

Appendix 2: Daily Operations Report(s)

Appendix 3: Technical Specifications



1. Introduction

1.1 Project Overview

Bibby HydroMap were commissioned by Xodus Group in June 2015 to carry out a geophysical and environmental survey at Holyhead Deep, Holyhead, Wales. CMACS Ltd were subcontracted by Bibby HydroMap to assist on the environmental study.

The survey was required to investigate the seabed and sub-surface conditions in order to plan any subsequent geotechnical investigations and assist with the design and placement of tidal generation units and associated foundation structures including an export subsea cable linked to a land based substation facility and a transformer positioned on the seabed.

The survey was carried out between 9 June and 5 July 2015. A site location plan is shown below.

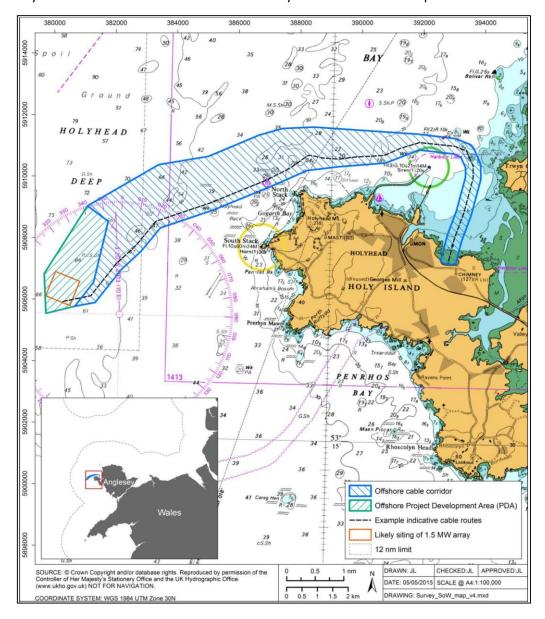


Figure 1: Site Location Plan



The main objectives of the surveys were as follows:

Geophysical Survey:

- To provide detail of the seabed conditions and bathymetry of the area
- To identify any debris, potential hazards and obstructions
- To identify any cable/ pipeline crossings as well as the presence of any existing subsea structures within the survey area
- To identify the presence of any points of archaeological and cultural heritage interest
- To produce laterally continuous interpretation of subsoil conditions where possible within the uppermost 5m below seabed
- Integrate the above data to optimise the installation of the subsea structures, cable route layout and planning of future geotechnical investigations

Environmental Survey:

- To document the seabed environment, habitats and species of conservational interest
- To ensure that all potential seabed biotopes and their distribution are sufficiently sampled in order to produce final habitat and biotope maps

In order to meet these objectives, multibeam bathymetry, side scan sonar, sub-bottom profiling and magnetometer data were acquired on site.

During the latter stages of the survey, an additional 'Route Development Area' survey was requested by the Client. This was undertaken within the inner section of the route bend between KP2.500 and KP4.500, across an area of approximately 0.58 km². Bathymetry and backscatter data were acquired at this location, with the backscatter data used for seabed features interpretation.

This Volume, Volume 1, is the Operations Report, which details the operational parameters, locations, times and techniques utilised during the survey carried out by MV Chartwell and MV Eagle. Volume 2, presents the preliminary results of the survey undertaken within the PDA and proposed export cable route. The preliminary Results Report encompasses the geophysical survey; the Environmental survey, provided by CMACS, will be included in the Final Report.

1.2 Operational Summary

The survey was conducted in two parts, The Project Development Area (PDA) and the cable route to the 5m contour and the inshore section of the cable route from the 5m contour into the beach.

Data acquisition for the PDA and Cable route to the 5m contour was undertaken from Bibby HydroMap's own dedicated shallow draft vessel MV Chartwell, equipped with Reson SeaBat 7101 Single Head Multibeam Echo Sounder, Klein 3000 Side Scan Sonar, Applied Acoustics AA200 Boomer, Geometrics G882 Magnetometer, and GeoAcoustics GeoPulse Pinger systems.

Description of Survey Areas:	Project Development Area (PDA) and Offshore cable corridor.
Survey Planning:	
	Water depth varies between approximately 85m to the high
Site Conditions:	water mark at the approach. Strong tidal currents. Thin, coarse seabed sediments over rock.
	9.6.2015 to 21.6.2015 Geophysical survey (MV Chartwell)



Schedule / Diary:	22.6.2015 to 2.7.2015 Environmental survey. (MV Chartwell)
	2.7.2015 to 5.7.2015 Geophysical and
	Environmental surveys (MV Eagle)
Additional Information:	

Table 1: Operational Summary Table



2. Project Vessel, Personnel & Equipment

2.1 Survey Vessel

MV Chartwell was mobilised at the Port of Holyhead, which was approximately 30 minutes transit time from the site.

MV Eagle was mobilised in Holyhead Marina, which was approximately 10 minutes from her survey area.

MV Chartwell is a 26m 24hr coastal survey vessel which carries Category 2 certification under the current MCA Code of Practice for Small Workboats and Pilot Boats. Details of vessel specifications can be found at the following address: http://www.bibbyhydromap.com/vessels/

MV Eagle is a 5m 12hr shallow water jet drive survey vessel. Her draft of 0.5m and the ability to dry out makes her suited for very shallow water intertidal surveys. Water jet propulsion enables Eagle to have an extremely high level of manoeuvrability and slow speed control. Eagle carries Category 3 certification under the current MCA Code of Practice for Small Workboats and Pilot Boats. Details of vessel specifications can be found at the following address:

http://www.bibbyhydromap.com/site/assets/files/1664/bhl eagle v0.pdf

All staff members and visitors were inducted to the vessel and made aware of the vessel HSE plan along with Bibby HydroMap's company policies and procedures. Details of this are held within the vessel HSE plan and can be provided on request.

Health & Safety meetings were held on board and attended by all members of the survey crew and client representatives. Any relevant meetings are detailed in section 5 of this report. The vessel offsets are provided in the Mobilisation Reports (see Appendix 1).

Comments Category **Details** Completely refitted in 2009, Chartwell 24hr Coastal Survey **MV Chartwell** Vessel. is a 26m purpose built survey vessel, ideal for coastal geophysical MCA SVC Category 1 investigations. available for specified contract She has a cruising speed of 15 knots (up to 150 miles from a and with a draft of 2.1m she has a safe haven) minimum safe working water depth of MCA SCV Category 2 4m. Chartwell can accommodate 9 (up to 60 miles from people and has a 5 to 7 day safe haven). operational capacity.



Category	Details	Comments
12h Coastal Survey Vessel. MCA SCV Category 3 (up to 30 miles from safe haven).	MV Eagle	Eagle is a purpose built shallow drafted survey vessel launched in 2003. Eagle is a heavy duty GRP, Halmatic, shallow drafted water jet propulsion catamaran with dimensions of 8.9m by 2.9m with a draft of 0.5m. The vessel has twin inboard engines which provide a fast cruising speed of over 15 knots, in optimum sea conditions. Eagle was purpose built for the Maritime Coastguard Agency (MCA) to the highest of build and fitting standards in 2003.

Table 2: Bibby HydroMap Survey Vessels

2.2 Project Personnel

The following personnel were involved during the acquisition stage of the project:

			Acquisit	ion			
Mike King	Project Manager						
Amy Gresty	Project Team Leader						
MV Chartwell	Party Chief	Geophysicist	Surveyor	Engineer	Vessel Crew	Client Rep	Biologist
Geophysical Survey	Mick Dougal	Aneka Hawkins	Greg Tandy	Rob Wells	Pat Hannigan	Francis Farrow	NA
					Steve Dalton		
					Finlay Munro		
Environmental Survey	Nick Bowley		Rosie Atkinson	Rob Wells	Giles Simmons	Francis Farrow	Ken Neil
					Karl Ward		Chris Hully
					Steven Dalton		Joel Kimber
MV Eagle	Party Chief	Geophysicist	Surveyor	Engineer	Vessel Crew	Client Rep	Biologist
Geophysical Survey	David Rider	David Rider	Josh Erratt	n/a	Tony Barcley	Manuela Secomandi	NA
					Dick Thurlow		
		Pro	ocessing and	Reporting			
Personnel	Team Leader	Geophysicist	Surveyor	CAD	GIS	Reporting	QC
	Amy Gresty	Aneka Hawkins	Peter White	Gill Reaney		Liliana Trindade	Rob White
		Theo				Cherri-Ann	Hugh
		Gaussen				Bones	Fraser
		Jenny					Jim
		Whitehead					Walters
		Ronan Hickey					Cherri-Ann
							Bones

Table 3: Project Personnel



2.3 Equipment List

The following equipment was utilised during survey data acquisition:

Equipment Utilised	MV Chartwell	MV Eagle
AAE Multi Element Hydrophone	✓	
Applanix POS MV 320 Aided Inertial Navigation System	✓	
Applied Acoustics AA200 Boomer Sub-Bottom Profiler	✓	
Applied Acoustics CSP300P/ CSP1000 Seismic Power Source	✓	
C-NAV 3050 dGNSS or Long Range RTK	✓	✓
Coda Technologies DA2000 Digital Data Acquisition System	✓	
Coda Technologies DA4G Digital Data Acquisition System	✓	
Coda Technologies GeoSurvey PC Acquisition System		✓
GeoAcoustics GeoPulse Pinger Sub-Bottom Profiler	✓	
Geometrics G882 Caesium Vapour Magnetometer	✓	✓
Hemisphere Crescent VS110 GPS Compass	✓	
Hemisphere Vector V1000 GNSS Compass		✓
IXSEA Octans IV Gyro Compass		
Klein 3000 Side Scan Sonar System	✓	
Klein 3900 Side Scan Sonar		✓
Knudsen 320M Dual Frequency Hydrographic Echo Sounder	✓	
QINSy Software Version 8.0	✓	
Reson SeaBat 7101 Single Head Multibeam Echo Sounder	✓	
Sonardyne Scout USBL System	✓	
T Count Cable Counter	✓	
Valeport Monitor Sound Velocity Probe	√	

Table 4: Equipment Utilisation



3. Acquired Data Quality

3.1 Bathymetry

The multibeam system performed as expected during acquisition, providing generally high quality data collection throughout the survey area. Data was continually monitored during acquisition by the online surveyor to ensure project specific and Bibby HydroMap's data standards were achieved.

The sound velocity profile of the water column was continually monitored during the survey, with profile collected at least every 12 hours. The profiles indicated minor variation during the survey, fluctuating between 1493 ms⁻¹ and 1494ms⁻¹. The recorded sound velocity information within the survey area indicates this variable had negligible influence in the total propagated uncertainty (TPU) of the multibeam soundings.

To quantify data quality, the bathymetry data was measured against the standards outlined within the IHO Standards for Hydrographic Surveys Special Publication No. 44, as specified in the scope of work. The scope of work for this project required data to be acquired in line with Order 1a requirements, which has been used for assessment.

IHO standards define the maximum allowable TPU for each order of survey – this is the total of all contributing random and systematic error sources found when measuring the depth of the seabed with an echo sounder. The standard divides TPU into two components; total horizontal uncertainty (THU) and total vertical uncertainty (TVU), given at the 95% confidence level.

THU accounts for geo-referencing and positioning errors associated with a survey in two dimensions (2D). TVU considers the errors in calculating the depth in one dimension (1D).

The maximum allowable TVU confidence uses the formula below. This equation divides error sources into two parameters:

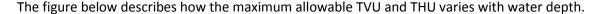
- Uncertainties that are independent of depth, represented by 'a';
- Uncertainties that are dependent of depth represented by 'b', with depth represented by 'd'.

$$\pm \sqrt{a^2 + (bxd)^2}$$

For IHO Order 1a surveys, the minimum requirements are as follows:

	Order 1a
Maximum allowable THU (95% confidence level)	5m plus 5% of Depth
Maximum allowable TVU	a = 0.5m
(95% confidence level)	b = 0.013
Full Sea Floor Search	Required
Feature Detection	Cubic Features >2m, in depths up to 40m, 10% of depth beyond 40m





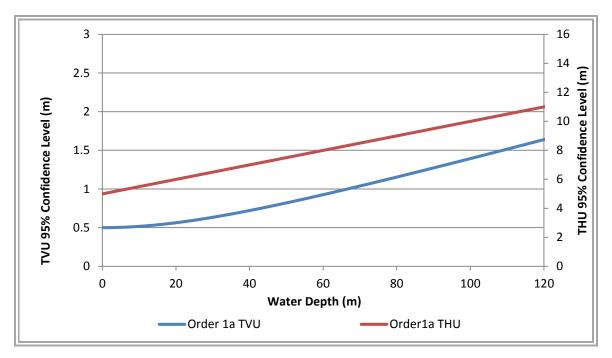


Figure 2: IHO Standard Maximum Allowable TVU and THU

3.1.1 Calculated Survey Error Budget

A TPU error budget was calculated for the complete survey system. This was completed using the Apriori Multibeam Uncertainty Simulation Tool (AMUST) software, sourced from the Rijkswaterstaat (RWS). AMUST requires the random and systematic errors of each part of the survey equipment installation to be entered, along with physical measurement accuracies. All error values were taken from manufacturer's documentation and dimensional control data. From these error estimates the simulator calculates THU and TVU for a single multibeam ping.

To ensure the survey system exceeded the minimum data standard, the calculated random position uncertainty (RPU) and random depth uncertainty (RDU) from AMUST were reviewed. The estimated uncertainties of each individual sensor and the resultant sum of these uncertainties for a single Reson 7101 swath are shown in the figures below, at a water depth of 30m (typical of the depths found on site).

The minimum standards according to the IHO Order 1a are present on each respective plot as shown below. In Figure 3 below, the overall accuracy of the position of the sounding along the swath (black line) does not exceed 1.75m and is below the maximum allowable THU of 6.3m (grey line).

In Figure 4 below, the uncertainty of the reduced depth of the swath (light blue line) is just above 0.28m, well below the maximum allowable TVU that is calculated as +/-0.634m.

The graphs above indicate that the calculated TPU for the survey is below the Order 1a maximum allowable uncertainty levels for both THU and TVU.



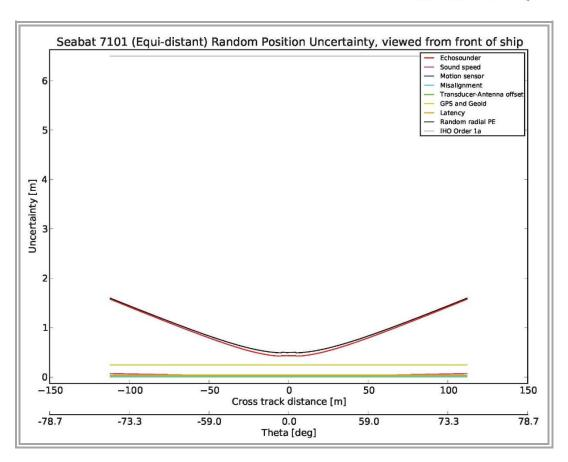


Figure 3: Calculated Total Horizontal Uncertainty

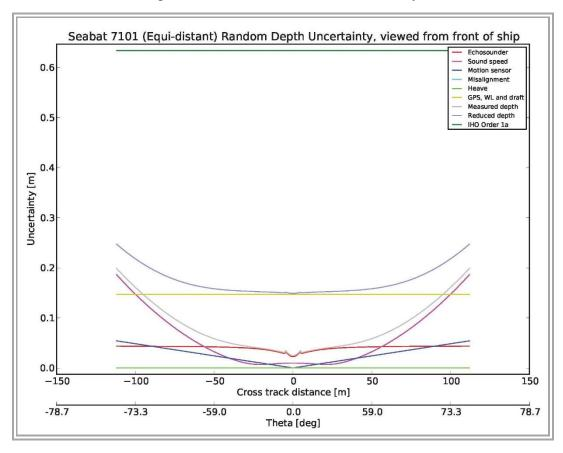


Figure 4: Calculated Total Vertical Uncertainty



3.2 Side Scan Sonar

The side scan sonar data collected was generally of good quality. Over 200% coverage was achieved allowing targets to be identified on more than one survey line and the centres of each swath to be covered. The fish was towed at an optimum height (for the range of 75 metres) of approximately 7.5 metres above the seabed. Occasional tugging was evident although this has not affected the quality of the final mosaic or the identification of any targets, features or seabed character. Similarly, positional data was of high quality, enabling accurate location of any targets and ensuring seabed features aligned on adjacent lines.

3.3 Magnetometer

The magnetometer and associated navigation data collected was of good quality. Some occasional noise spikes are present in the magnetometer data.

3.4 Sub-Bottom Profiler

The pinger data collected was generally of high quality and high resolution data was recorded to a depth of 5m minimum.

Boomer data was also acquired to a minimum depth of 10m. The boomer data was mostly of good quality however occasional blanking was evident, although this has not affected the quality of the data or the identification of any targets, features or seabed character.



4. Data Processing

4.1 Bathymetry

The majority of the data collected was processed at the Bibby HydroMap office with final processing and quality control completed at the Bibby HydroMap office. Bathymetry data processing was carried out using QPS Qimera. This software allows the user to apply tidal data, sound velocity corrections, edit bathymetry soundings and view the associated peripheral data for each multibeam ping to make adjustments where necessary. Qimera allows the user to visualise bathymetry data as a DTM surface whilst referencing the individual data lines. The DTM surface can show various attributes associated with the dataset including mean depth, standard deviation and hit count and modifications during data editing.

4.1.1 Vertical Reduction Methodology

The vertical datum used for all measurements was Lowest Astronomical Tide (LAT), as defined in the Project Scope, using the UKHO VORF model.

The reduction of data to the defined vertical datum used a GNSS height measurement based approach. The observed heights from the C-Nav 3050 GNSS system were reduced using the VORF (LAT) geoid/ellipsoid separation model.

QINSy was setup to apply the VORF LAT separation model to reduce the height observations of the C-Nav 3050 GNSS, which are accurate to +/-10cm utilising the C-Nav C² correction service. This reduced LAT height was applied to multibeam soundings to calculate the reduced depth.

It was necessary to integrated post processed GNSS height data to parts of the acquired data set where a poor quality height solution was being provided by the C-Nav 3050 GNSS. Logged GNSS observations for these time periods were processed using the Post-Processed Kinematic (PPK) module inside Novatel's Waypoint post processing software. GNSS data (1Hz) was converted to the software format. Nearby base station observations from Holyhead were acquired from the Leica Spiderweb website and imported into the software. With the Holyhead base station loaded Novatel's AdVance RTK (ARTK) processing was used, where carrier phase ambiguities are fixed for high accuracy positioning. The software then combined and smoothed the computed forwards and backwards trajectories in time, which resulted in an improvement in the position, velocity and accuracy to less than 10cm (1 sigma), depending on baseline lengths.

The processed data were outputted as a text navigation file, then imported into Qimera and integrated as the new GNSS height source.

4.1.2 Processing Methodology

The processed data files were gridded and reviewed in Qimera. The gridded surface was checked for data quality and accurate reduction in line with Order 1a, and to ensure all ancillary data was applied correctly before Processing Manager was used to correct and filter bathymetric data.

Data editing was completed using a combination of editing and cleaning tools built inside Qimera. Qimera allows the bathymetry surface to update with the changes made by the processor, which enables real-time validation of the data editing.



Once cleaned, a combined surface of the multibeam data was generated at 1m bin resolution and used for the creation of seabed imagery and exports of XYZ files.

4.1.3 Processed Quality Checks

All bathymetry processing followed a structured workflow with clearly defined QC checkpoints. All filtering, corrections and comments were recorded in a detailed processing log prior to a full QC check. Each data output from the approved bathymetry surface was documented and checked before being added to the project charting.

Before the processed bathymetry surface was approved the standard deviation and sounding density of the gridded surface were checked.

The computed standard deviation surface was used during processing to assess the quality of neighbouring swaths. Uniformly high standard deviation values on overlapping swaths indicate poor data correlation, relating to problems with the application of peripheral data and/or tidal reduction.

Standard deviation also highlights the roughness of the seabed surface. Flat and featureless seabed has low standard deviation, whereas a seabed with features such as exposed bedrock, megaripples, steep slopes and prominent wrecks usually have high standard deviation values.

The average standard deviation of this survey is 0.15m, which was considered an acceptable level for this survey. The figure below shows an example the standard deviation of the final processed surface.

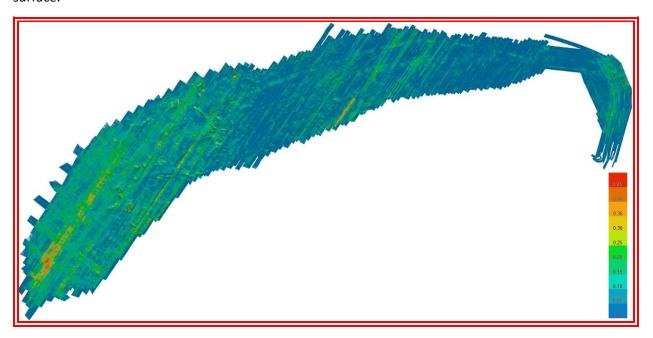


Figure 5: Gridded Standard Deviation per 1.0m x 1.0m Cell

The sounding density surface assesses whether the processed bathymetry met the feature detection and data coverage requirements of the specified IHO standard. The scope of work for this project specified 100% coverage with multibeam data and an assumed data density of 9 soundings per gridded cell to provide an acceptable surface.



The average sounding density across the survey area was calculated as 15 soundings within a 1m x 1m cell. The figure below shows an example of the sounding density of the final processed gridded surface.




Figure 6: Sounding Density per 1.0m x 1.0m Cell

Full coverage was achieved, meeting Order 1a requirements for full sea floor search. The striping in the figure represents the overlap in multibeam swaths required to achieve complete ensonification. The feature detection criteria for Order 1a have been achieved. The final gridded surface is binned at 1m, exceeding the minimum size of detectable features for the water depth. This bin size provided a sounding density exceeding the minimum of 9 soundings per cell assumed necessary for accurate feature detection.

4.1.4 Backscatter Data Processing

Fledermaus Geocoder Toolbox (FMGT) was utilised to process the backscatter data acquired within the cable route development area. FMGT has been designed specifically to process backscatter data from multibeam systems and utilises the Geocoder algorithms to produce an adjusted backscatter mosaic. The software supports multiple file formats. For this project pairs of QINSy database and QPD files were used.

Data were loaded into FMGT with the databases and QPDs merged to a single GSF file. This process utilised the QPD files created during the bathymetry processing and the raw QINSy database files containing backscatter data.

Backscatter adjustments and filtering were undertaken by an automated process within the software, which applies specific parameters for RESON backscatter data to create normalised data files ready for visualising in a single mosaic.

All data files were normalised and mosaicked image with a suitable range set was exported. The image was then integrated with the side scan sonar results for seabed feature interpretation.



4.2 Side Scan Sonar

The side scan sonar data was processed in Coda Survey Engine Mosaic+ software, allowing accurate picking of the seabed before applying a slant range correction and playing in to the mosaic.

The navigation data recorded in the side scan data during acquisition was then filtered to remove any bad position fixes and create a smooth position interpolated for each sonar ping. A fixed layback of 1.85 metres was applied to account for the separation between the USBL beacon and towfish transceivers. The position of the side scan data was compared to the bathymetry to check that the position of significant targets match between the two datasets, within the specified tolerances. The data was enhanced in the mosaic window by applying TVGs and layering the data accordingly to create a final image of the seabed.




Figure 7: Example Image from the Side Scan Sonar Mosaic

Targets were picked using a boulder density analysis method. The survey area was divided into a grid of areas for the boulder density analysis. Within each area up to 10 examples of the largest boulders were picked and dimensions measured in the waterfall display. This also helped to check positional data. The final mosaic was exported as a GeoTiff image at a resolution of 10 pixels per metre. The mosaic Geotiff and targets were imported into Bentley MicroStation and all boulders with dimensions greater than 0.3m were picked within representative 1000m² circular areas within each section of the grid to provide a boulder density of each grid area. The mosaics were also imported into Bentley Microstation/ArcGIS for charting and reporting.



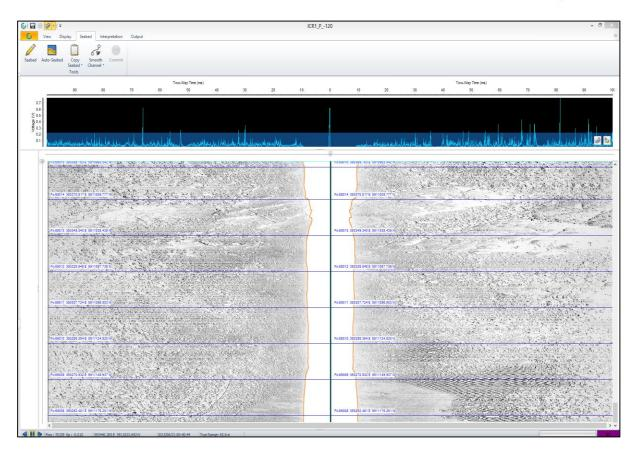


Figure 8: Example Image from the Side Scan Sonar Waterfall

In Survey Engine Mosaic+, the GIS window allows other datasets to be imported (e.g. bathymetry GeoTiffs, dxfs etc.) and shows how they line up against the side scan sonar data.

Once the data was processed it was integrated with the magnetometer, bathymetry and seismic data to guarantee full interpretation.

4.3 Magnetometer

The magnetometer data was processed in Oasis Montaj allowing filtering to remove any long wavelength magnetic signals caused by diurnal variation and/or regional geology. The software was also used for gridding and interpretation of large magnetometer datasets to produce a target listing.

To begin this process, a long wavelength approximation of the magnetometer data was undertaken, using a non-linear filter over a user defined number of samples. This effectively used a sliding window to average the data set; the number of samples or window over which this averaging was performed was manipulated by the interpreting geophysicist to highlight different features. These averaged values were then subtracted from the total field to produce a residual value.

Once a residual value was calculated, the data was gridded to help visualise the data and to produce plots of the residual values. This grid showed any trends in the data that can help identify cables, pipelines and geology.



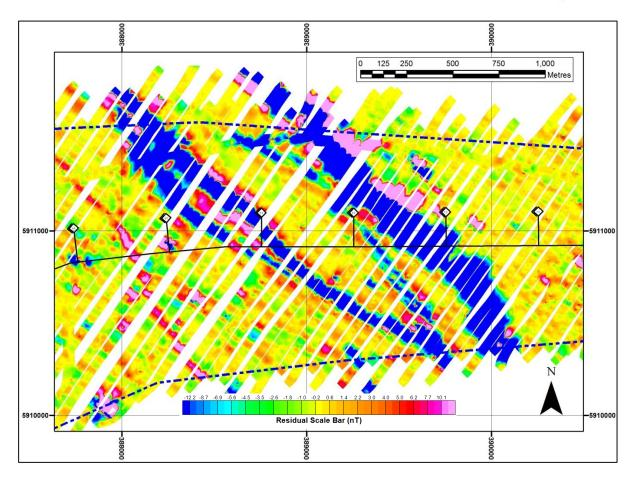


Figure 9: Example Image from Magnetometer Grid

The data was then interpreted and anomalies were picked and measured before a listing was exported and reported.

4.4 Sub-Bottom Profiler

The data was processed in Coda Survey Engine Seismic+, allowing accurate picking of the seabed then applying time varied gain amplification, frequency filters, swell filters etc. to enhance the data. Horizons were picked and interpreted and the GIS window allowed other datasets to be imported (e.g. side scan sonar mosaic, dxfs etc.) to show where they lie against the sub-bottom data.

Profiles were created in Seismic+ for each RPL requested by the client and imported into ArcGIS. The horizons were then reduced vertically using the bathymetry XYZ data and plotted before they were exported and charted in AutoCAD or MicroStation.

Isopachytes were created for inferred rock/coarse granular material down to a depth of 55m. 1m interval contours were used to a depth of 5m, followed by 5m interval contours to a depth of 55m. A 7.5m contour was also created. Significant horizons were picked on all lines and exported from Seismic+ as an XYZ. This was then imported into ArcGIS and contoured. The contours are exported and charted in AutoCAD or MicroStation.



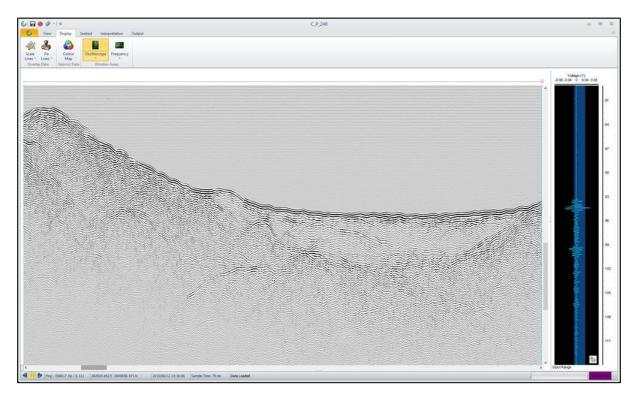


Figure 10: Example Pinger data from Seismic Waterfall showing a thin pocket of sediment over rockhead.

The sub-bottom data was quality controlled against the side scan sonar and bathymetry data to ensure the datasets cross correlated.



5. Health & Safety

All work undertaken during the contract by Bibby HydroMap personnel was carried out within the general guidelines of the companies Health and Safety Policy, as defined within the Vessel HSE Plan for MV Chartwell HSE Reporting procedures are detailed fully in Section 3.4.7 (Incident Reporting) of the HSE Plan. These are also discussed in Sections 3.2.5 (HSE Meeting Structures) and 3.4.5 (Change Procedures). This document is read, understood and signed by all on-board parties.

Personal Protective Equipment (PPE) was worn throughout the contract, as required.

Bibby HydroMap personnel worked within project safety guidelines and plans adopted by Xodus Group.

Prior to the commencement of any field operations, the following activities were completed:

- Field Staff Project Briefing;
- Vessel Induction;
- Project Safety Meeting;
- Abandon Ship Drill.

No accidents or injuries were reported during the contract. The minutes of all safety meetings and any incident/accident reports were forwarded on to the Xodus Group along with the daily progress reports. These documents can be provided on request.

Table 5 summarises the measures/ actions taken during the survey for both Eagle and Chartwell.

HSE Activity	MV Chartwell	MV Eagle
Tool box talks	46	3
Safety meetings	4	0
Safety observations	9	1
Near misses	0	0
Safety incidents	0	0

Table 5: Summary of health & safety activities



List of Standard Abbreviations

ADCP	Acoustic Doppler Current Profiler	MLWN	Mean Low Water Neaps
CAD	Computer Aided Design	MLWS	Mean Low Water Springs
CD	Chart Datum	MNR	Mean Neap Range
CM	Central Meridian	MSL	Mean Sea Level
CPU	Central Processing Unit	MSR	Mean Spring Range
CTD	Conductivity Temperature Depth	OD(N)	Ordnance Datum (Newlyn)
dGPS	differential Global Positioning System	OSGB	Ordnance Survey of Great Britain
dxf	Drawing Exchange Format (AutoCAD file)	OSTN02	Ordnance Survey Transformation Network
ED50	European Datum 1950	PCS	Processing Control System
EGM96	Earth Gravitational Model 1996	PPE	Personal Protective Equipment
EGNOS	Euro Geostationary Navigation Overlay Service	PPM	Parts Per Million
ESA	European Space Agency	PPP	Precise Point Positioning
GAMS	GPS Azimuth Measurement Subsystem	PPS	Pulse per Second
GLA	General Lighthouse Authority	QC	Quality Control
GNSS	Global Navigation Satellite System	RIB	Rigid Inflatable Boat
GSM	Global System for Mobile Communications	RPL	Route Position List
HAT	Highest Astronomical Tide	RMS	Route Mean Square
HF	High Frequency	RTCM	Radio Technical Commission for
			Maritime Services
Hz	Hertz	RTK	Real Time Kinematic
IHO	International Hydrographic Organisation	SBAS	Satellite Based Augmentation System
IMO	International Maritime Organisation	SD	Standard Deviation
INS	Inertial Navigation System	SVP	Sound Velocity Probe
kHz	Kilohertz	SVP	Sound Velocity Profile
km	Kilometre	SVS	Sound Velocity Sensor
KP	Kilometre Post	TPU	Total Propagated Uncertainty
LAT	Lowest Astronomical Tide	TVG	Time Variable Gain
LRK	Long Range Kinematic	UHF	Ultra High Frequency
MCA	Maritime & Coastguard Agency	USBL	Ultra Short Base Line
MF	Medium Frequency	UTM	Universal Transverse Mercator
MHWI	Mean High Water Interval	VHF	Very High Frequency
MHWN	Mean High Water Neaps	WAAS	Wide Area Augmentation System
MHWS	Mean High Water Springs	WGS84	World Geodetic System 1984
MHz	Megahertz	WSM	Wideband Sub Mini
MLWI	Mean Low Water Interval		



References

IHO Standards for Hydrographic Surveys Special Publication No. 44, 5th Edition, February 2008 (https://www.iho.int/iho_pubs/standard/S-44_5E.pdf)



Appendices

Appendix 1 - Mobilisation Report(s) including Vessel Offset Table

Appendix 2 - Daily Operations Report(s)

Appendix 3 - Technical Specifications



Appendix 1

Mobilisation Report(s) including Vessel Offset Table





Deep Green Project – Holyhead Deep Project Site and Export Cable Route: Offshore Survey

Mobilisation Report

2015-021

June 2015

Prepared For	Francis Farrow (francis.farrow@btinternet.com)
Project Manager	M King (Michael.king@bibbyhydromap.com)
Report Author	G Tandy/ M Dougal / A Hawkins
Report Review and Authorisation	
Bibby Hydromap Project Reference	2015 - 021
Revision	01



Services Warranty

Based upon an agreed contract (The Contract) between Bibby HydroMap and the Xodus Group (the Client), this report and all it contains, together with its associated works and services, has been designed solely to meet the requirements of The Contract.

Any changes in the circumstances for the use of this report, such as changes in site conditions, differing final objectives of the Client, or changes to legislation existing at the time the report was produced, then some or all of the results contained within may not be valid and Bibby HydroMap can accept no liability for such usage. In case of doubt, please consult Bibby HydroMap.

Report Revisions

Revision Number	Date of Issue	Comments
01	23/06/2015	For reference only



Contents

1.	Introduction1
1.1	Vessel MV Chartwell1
1.2	Geodetic Parameters
1.2.1	Vertical Datum and Tidal Reduction2
1.2.2	Time
1.2.3	Units of Measurement
1.3	Equipment List
2. Vesse	el Offsets3
2.1	Common Reference Point3
2.2.1	INS/IMU Offsets4
3.	Equipment5
3.1	Global Positioning Systems5
3.1.1	Navigation Verification5
3.1.2	Primary and Secondary GPS System Comparison6
3.1.7	Drafts (During Mobilisation)7
3.2	Heading and Motion8
3.2.1	Calibration and Verification8
3.2.2	QINSy Heading Corrections9
3.2.3	POS M/V GAMS9
3.2.3	Interfacing Settings9
3.2.4	Timing Pulse (PPS)10
3.3	Echo Sounders
3.3.1	Multi Beam Echo Sounders
3.3.2	Latency Test
3.3.3	MBES Wreck Verification
3.3.3	Single Beam Echo Sounders
3.4.1	Sound Velocity Profile and Sensor Validation18
3.5	Subsurface Positioning
3.5.1	USBL Calibration19
3.6	Side Scan Sonar22



3.6.1	Side Scan Sonar Rub Test	22
3.7	Sub Bottom Profilers	23
3.8	Magnetometers	24
3.8.1	Magnetometer Pressure Sensor Verification	25
4.	Acquisition Software	25
4. 4.1	Acquisition Software	
	·	25



Appendices

Appendix I: Mobilisation Revisions

Appendix II: Vessel Specification

Appendix III: POS MV Installation

Appendix IV: SVP Calibration Certificate



1. Introduction

MV Chartwell was commissioned in May 2015 to support an ongoing contract between the Xodus Group and Bibby HydroMap at the Holyhead Deep Water site. The scope of work included the acquisition of bathymetry and geophysical data.

It should be noted that some of these calibrations took place on the previous contract, and this is reflected in the calibration information where required.

1.1 Vessel MV Chartwell

Bibby Hydromap own dedicated survey vessel, MV Chartwell was utilised on a 24 hour basis throughout the survey period. The vessel was mobilised at and operated from Liverpool. Mobilisation verifications were carried over two wreck sites in the Holyhead deep green area.

MV Chartwell is a purpose built mono-hull survey vessel. The vessel has dimensions of 26.5m by 5.8m and a draft of 2.2m, providing a stable working platform. Further information regarding this vessel is presented in Appendix 1 to this report.



2015-021 Mob rev00 Page | 1



1.2 Geodetic Parameters

GNSS systems mobilised for this project are referenced to the World Geodetic System, 1984 (WGS84), utilising the ITRS89 realization. All survey area coordinates are in terms of:

Datum:	WGS84
Conversion Factor to m	
Spheroid	WGS84
Semi-Major Axis	6378137.00m
Semi-Minor axis	6356752.314m
Inverse Flattening (I/F)	298.257223563000

Projection	Universal Transverse Mercator (North Hemisphere)
False Easting	500000.000m
False Northing	0.000m
Latitude of Origin	00;00;00.00000 N
Central Meridian	003;00;00.00000 W
UTM Zone	30 North
Scale Factor on CM	0.9996
Units:	Metres

1.2.1 Vertical Datum and Tidal Reduction

Tidal Reduction Online	Accurate Heights to VORF LAT
Processed Tidal Reduction for Site Reports	Accurate Heights to VORF LAT

1.2.2 Time

Raw Data	UTC
Survey Log Sheets	UTC
Reports	UTC

1.2.3 Units of Measurement

Linear	Metres (m)	
Angular	Degrees (°, positive clockwise)	Except for Datum Transformation

1.3 Equipment List

The specification sheets for the equipment listed can be viewed at the following address: http://www.bibbyhydromap.com/spec-sheets/

Hardware		Asset Number
Global Positioning System 1	CNAV 3050 (CCS)	SUR0270
Global Positioning System 2	POS MV (220) WAVEMASTER	SUR0335
Global Positioning System 3	Hemisphere VS110	OP0113
Gyro 1	POS MV (220) WAVEMASTER	SUR0335
Gyro 2	Hemisphere VS110	OP0113



Hardware	Asset Number	
Motion Reference Unit 1	POS MV (220) WAVEMASTER	SUR0335
Multibeam Echo Sounder	RESON 7101	SUR0147 /SUR0148
Single Beam Echo Sounder	Knudsen 320 LF	SUR0111
Side Scan Sonar 1	Klein 3000	SUR0403
Side Scan Sonar 2	Klein 3000	Serial No. 568
Magnetometer 1	Geomatics G882	SUR0011
Magnetometer 2	Geomatics G882	SUR0012
USBL	Sonardyne Scout+	SUR0171 /SUR0172
Sound Velocity Profiler	Valeport Mini SVP	SUR0292

Software		
Survey Acquisition	QINSy 8.1.2015.03.31	
Geophysics Acquisition	CODA	

2. Vessel Offsets

2.1 Common Reference Point

The Common Reference Point (CRP) has been defined as part of a dimensional survey that was completed by RESON on 22nd Oct 2012, and supplemented by further surveys conducted by Bibby HydroMap on 08th July 2014. The dimensional survey established all offsets relative to the defined CRP and the mounting angles of Motion Reference Units and Multi-beam with respect to the Vessel Reference Frame (VRF). The full offset listings from the Dimensional Control Survey are presented in Appendix 3.

The CRP was defined along the Centreline of the vessel, under the rear door of the wheelhouse. The Centre of Gravity (CoG) was computed as 1.91m below this point. All Offsets are referenced to the COG with respect to the VRF.



Main Offsets

Sign Convention		K axis		Y axis	Z axis	
o.g., com cincon	Starb	oard: +ve	В	Bow: +ve Up: +ve		⁄e
CRP	X (+ve Starboard)	Y (+ve Forward)	Z (+up)	Comments		
	0	0	1.91	Survey mark be	low survey ro	om door
Antennas	X (+ve Starboard)	Y (+ve Forward)	Z - GPS plate to CoG Z (+up)	Antenna	CoG to base of antenna Z (+up)	CoG to phase centre Z (+up)
CNAV 3050	1.962	-0.357	4.807	NAVANT3001R	4.927	4.975
POS MV Primary	1.963	-0.757	4.807	Zephyr 2	4.866	4.929
POS MV Secondary	-1.932	-0.773	4.797	Zephyr 2	4.854	4.917
Hemisphere	-1.63	-0.773	4.797	4.817		
Echosounders	Х	Υ	Z (+up)	Co	mments	
RESON Tx	1.522	-3.341	-1.948			
RESON Rx	1.522	-3.040	-1.864			
RESON AC	1.522	-3.341	-1.864			
Knudsen 320	0.500	6.163	-2.015			
IMU	X	Υ	Z (+up)	Co	mments	
POS MV Output	0	0	0			
Actual IMU	2.467	-3.651	0.078	Y is forwar	ds, Z positive	Up
Sensor 2 (MBES)	1.522	-3.341	-1.864	Y is forwar	ds, Z positive	Up
USBL	X	Υ	Z +up (CoG)	Comments		
Sonardyne Scout	-2.77	-5	-3.13			
Towpoints				Co	mments	
Low A-Frame Stbd	0.464	-11.380	3.231			
Stbd Davit	4.317	-10.845	3.030			

Note: CoG - Centre of Gravity

2.2.1 INS/IMU Offsets

Sign Convention	X axis	Y axis	Z axis	
Sign Convention	+ve Forward	+ve Starboard	+ve Down	

Applanix PosMV Wavemaster Lever	.,	.,	_	
Arms	Х	Υ	Z	Comments
Ref to IMU Lever Arm	-3.651	2.467	-0.078	
Ref. to Primary GPS Lever Arm	-0.757	1.963	-4.929	
Ref. to Sensor 1 Lever Arm	0	0	0	
Ref. to Sensor 2 Lever Arm	-3.341	1.522	1.864	RESON 7101
Ref. to Centre of Rotation Lever Arm	0	0	0	
Mounting Angles – Tate-Bryant				
Rotation	Roll	Pitch	Heading	Comments
IMU Frame w.r.t. Ref. Frame	3.601	-1.993	3.775	
Sensor 1 with respect to Ref	0	0	0	
Sensor 2 with respect to Ref	0	0		



3. Equipment

3.1 Global Positioning Systems

Position	Model	Serial	DGNSS	Antonna	Antenna	
Navigation	iviouei	No.	Corrections	Antenna	Interval	Format
Primary	CNAV 3050	11619	CCS (RTG)	NAVANT3001R	5Hz	.cnav3050, db
Secondary	POS MV	3877	dGPS	Zephyr 2	50Hz	.000, db

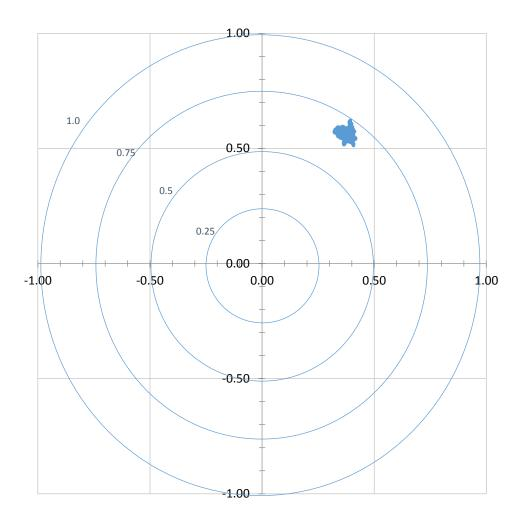
3.1.1 Navigation Verification

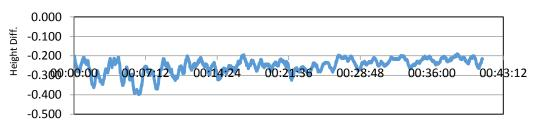
In order to calibrate the navigation systems, the CNAV 3050 RTG receiver was removed and placed over a known Passive GPS station. For this calibration, the receiver unit was left in place for a period of 30 minutes, with readings taken every second.

Navigation Check Location	Office Passive Station
Verification Date	28/04/2015
GPS System Used	CNAV 3050
Corrections Used	CCS RTG
Recording Duration	30 minutes

GPS data was subsequently logged within QPS QINSy, averaged and the Computed minus Observed (C-O) values are shown in the table below.







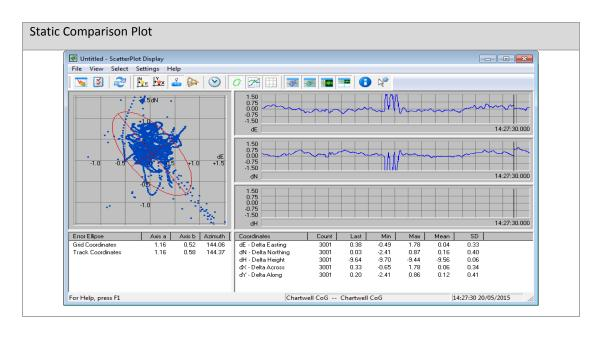
Mean Position	Passive Station Coordinates	Passive station (Survey Datum)	Recorded Value (Survey Datum)	St. Dev	C-O
Coord System	ETRS89	ETRS89 UTM30N	WGS84UTM30N		
Easting/Longitude	002 58 10.264 W	502029.853	502030.2312	0.017	0.00
Northing/Latitude	53 20 02.433 N	5909427.767	5909429.328	0.015	0.001
Height	85.538	85.538	85.285	0.043	0.039

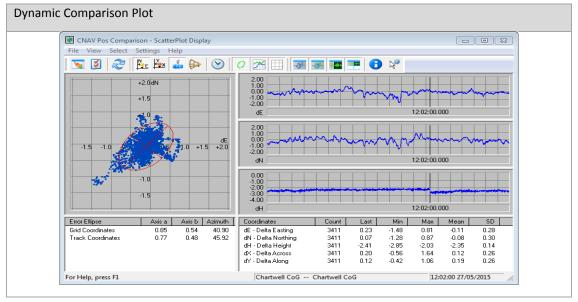
3.1.2 Primary and Secondary GPS System Comparison

A primary and secondary GPS system comparison was performed alongside Huskinson's Dock, Liverpool. The GPS data was subsequently logged within QPS QINSy, averaged and the Computed minus Observed (C-O) values are shown in the table below:



	Easting (m)	Northing (m)
Primary GPS	499923.3778	5920508.118
Secondary GPS	499922.9413	5920506.693
Difference (C-O)	0.4365	1.425

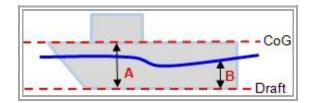




3.1.7 Drafts (During Mobilisation)

Software	QINSy		
	Measurement (m) Position Sent		
Draft Point	-1.948	MBES	
Height Above Draft Point (m) A	1.948	Draft to CoG/CRP. Positive Value	
Manual Draft (m) B	1.186	Positive Value	



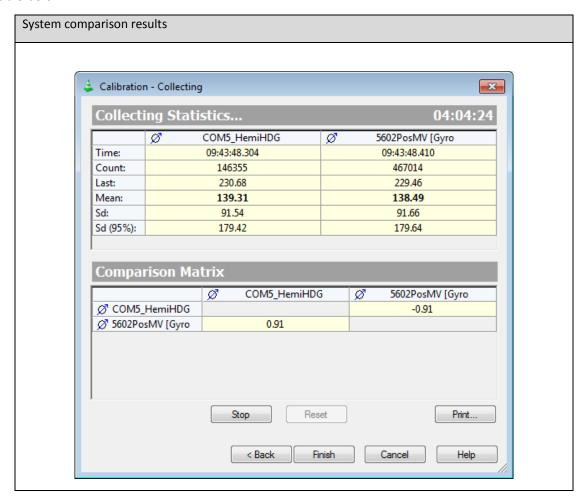


3.2 Heading and Motion

Motion Reference	Model	Serial No.	Control Software	Recorded Format
Primary	PosMV (220)	3877	PosView 5.8	.qpd/.000
Secondary	Hemisphere	0923- 9420-0025	NA	.qpd

3.2.1 Calibration and Verification

A dynamic comparison of the primary and secondary heading systems was carried out whilst at sea. The heading values of both systems were logged over a period of 4 hours, where the vessel had undertaken numerous manouvers testing all headings. The results of the comparison are shown in the table below:





	Gyro 1	Gyro 2
Observation Count	467014	146355
Mean Heading Result	138.49	139.31
Result Standard Deviation	179.64	179.42

3.2.2 QINSy Heading Corrections

QINSy Heading Correction for Gyro 1 (C-O)	0
QINSy Heading Correction for Gyro 2 (C-O)	-0.82

3.2.3 POS M/V GAMS

Prior to completing the GPS Azimuth Measurement Subsystem (GAMS) calibration routine for the APPLANIX POS MV 320, the heading threshold was set, with all other offsets in the GAMS (GPS Azimuth Measurement Subsystem) set to zero. The GPS Position Dilution of Precision (PDOP) was checked to ensure a good satellite configuration was present during the calibration. A series of fast manoeuvres were undertaken, until the calibration threshold was reached, the GAMS calibration then resolved the baseline vectors and antennae separation.

At present, a fault with the GAMS calibration software has prevented the antenna separation and baseline vector being calculated. From the dimensional survey of the vessel, the offsets of the primary and secondary antennas are known, meaning the offsets can be calculated manually.

Antenna	Port	Starboard	Difference
X	1.963	Baseline X	-1.932
Υ	-0.757	Baseline Y	-0.773
Z	4.929	Baseline Z	4.917

On the 27th May a GAMS calibration was able to be conducted. The offset results calculated on completion of the GAMS routine proved that the initial offsets used were correct.

Location	Liverpool	Date	27/05/2015
Heading Threshold	0.5	Baseline X	-3.895
Aerial Separation	3.895	Baseline Y	-0.016
Heading Correction	0	Baseline Z	-0.012

3.2.3 Interfacing Settings

PosMV Wavemaster Configuration

PosMV

Ethernet Realtime Output Control:

Sensor Navigation Solution (1 or 2)	Sensor1
Output Rate (Hz)	50

Serial Outputs - Motion to Multibeam Echo Sounder



PORT	1	2	3	4	5
Data Format	TSS1	\$PRDID	\$GPGGA		
Interfaced	Reson 7101	Sonardyne	Sonardyne		
to		Scout	Scout		
Update Rate (Hz)	20Hz	10Hz	10Hz		
Baud Rate	115200	57600	38400		
Lever Arm	Sensor 2	NA	NA		
Roll Positive Sense	Port Up	Port Up	Port Up		
Pitch Positive Sense	Bow Up	Bow Up	Bow Up		
Heave Positive Sense	Heave Up	Heave Up	Heave Up		

3.2.4 Timing Pulse (PPS)

	System	Positive/Negative
Pulse Source	CNAV 3050	Negative
Pulse Used by	QINSy	Negative
,	RESON 7101	Falling

3.3 Echo Sounders

Echo Sounder System	Model	Serial No.	Control Software Version	Rx, Tx	Recorded Format
MBES	Reson 7101	K977	7k control	Reson Bathy 7027	Qinsy db
SBES	Knudsen 320 M	8185013	Echo control	DBT	Qinsy db

3.3.1 Multi Beam Echo Sounders

			Notes
System	Reson 72	101	
SV Sensor	Reson SV	S 70	
Mounting	Hull Mou	nted	
Software	FP 2.3		
High Frequency	240	kHz	
Low Frequency	NA	kHz	
Offset (Transducer to waterline)	1.186	m	
Operational Mode	Best Coverage		
Absorption	60	dB/km	
Spreading	30	dB	

During first deployment, the Multibeam settings were optimised for the environmental conditions. The follow values were used at the beginning of acquisition.



			Notes
Pulse Length	67	μs	
Power	214	dB	
Gain	13	dB	
Range	50	m	
Coverage Angle	125	deg	
Max Ping Rate	50	p/s	

The multibeam system was subject to a calibration routine, which involved the collection of overlapping data along three survey lines, run in alternate directions up and down slope, or across a feature such as a wreck, and across a flat seabed, in order to resolve the residual bias in the transducer mounting. A pulse per second (PPS) system is interfaced into the navigation computer and this precise timing system eliminates any latency issues, nevertheless a latency check is performed to prove that there isn't such an issue. These parameters are entered into QPS QINSy, along with transducer draft, speed of sound profile and tidal data, in order to create the corrected XYZ files.

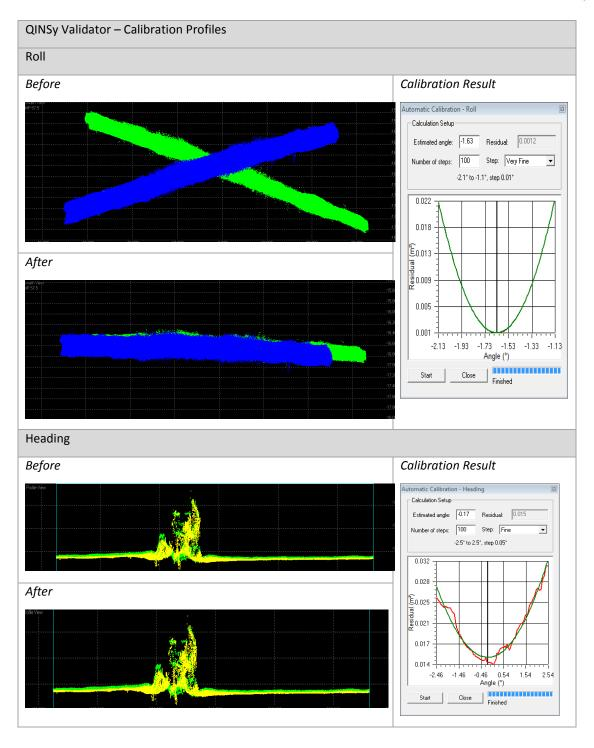
The multibeam calibration was performed after the heading verification. An SVP dip was taken prior to the calibration.

Location	Burbo Bank	Easting	Northing	
Location	DUIDO DAIIK	474523	5926590	
Water Depth Range	12m to 16m	MBES Range Setting	35m	
Date of Collection		Date of Processing		

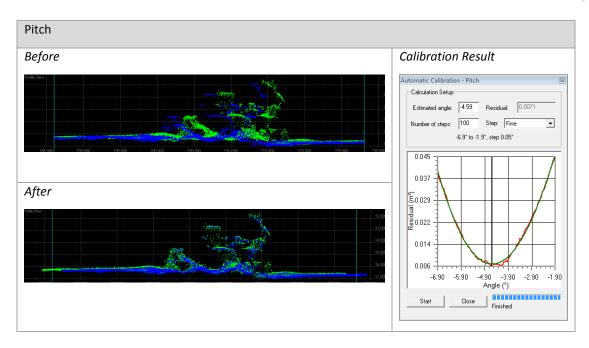
Calibration Lines	Line Name	Dir	Notes	For
Port	MBES_CAL_P25	←	50% overlap of centre lines	Heading
Centre 1	MBES_CAL_CL	\rightarrow	100% of centre line 2	Heading, roll & pitch
Centre 2	MBES_CAL_CL	←	100% of centre line 1	Heading, roll & pitch
Starboard	MBES_CAL_S25	\rightarrow	50% overlap of centre lines	Heading
CENTRE 3	MBES_CAL_CL	\rightarrow	100% overlap w/ CENTRE 4	Latency, 3kts
CENTRE 4	MBES_CAL_CL	\rightarrow	100% overlap w/ CENTRE 3	Latency, 6kts

Calibration Results	Roll	Heading	Pitch
Value (Degrees)	-1.63	-0.17	-4.59

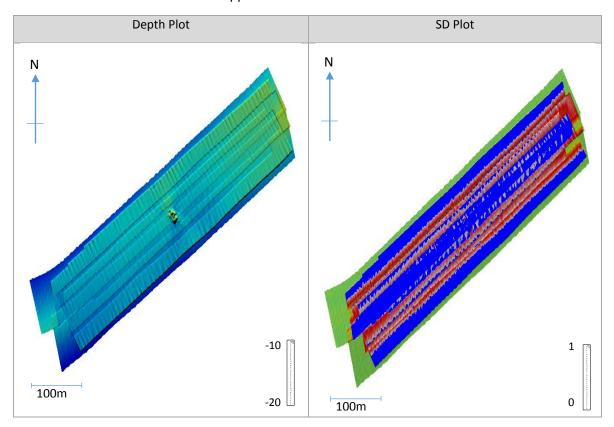






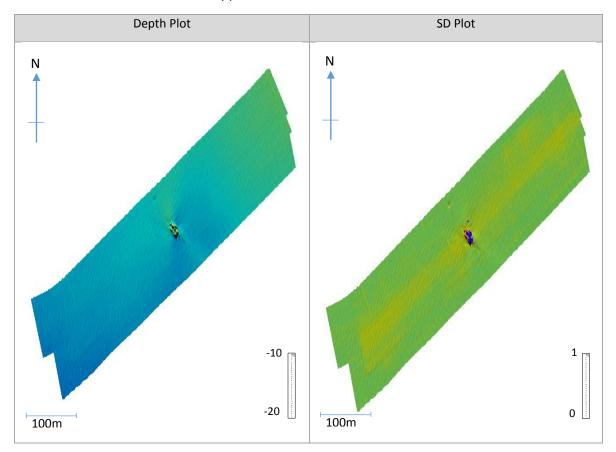


Before calibration values have been applied





After calibration values have been applied

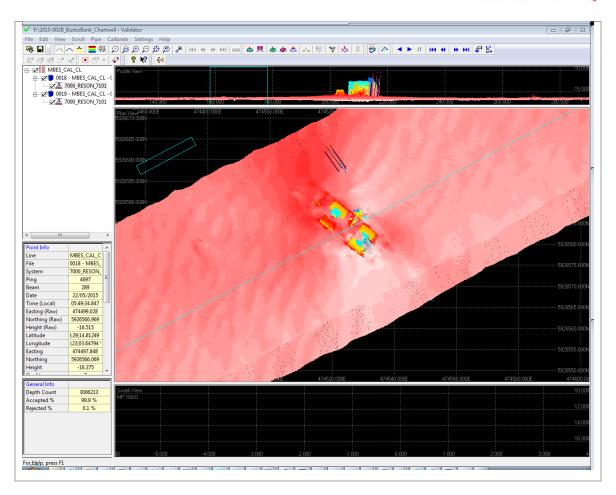


3.3.2 Latency Test

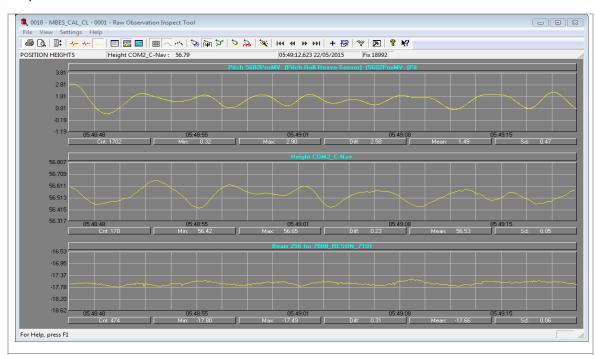
Two multibeam datasets is collected over each other, running in the same direction at a slow speed and at the maximum speed (Limited to MBES mounting arrangement). These are then compared in QINSy to see if there is a latency issue.

Latency (3 knots and 6 knots)		





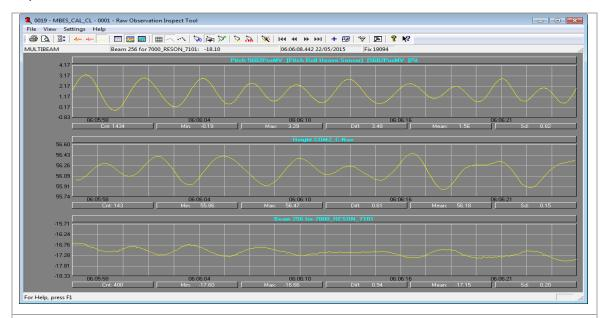
Slow speed line



Time Stamping MBES. Raw MRU Heave vs GPS Height vs MBES Nadir Beam. The Graph shows that the time stamping for each system oscillation matches accurately.




Fast speed line



Time Stamping MBES. Raw MRU Heave vs GPS Height vs MBES Nadir Beam. The Graph shows that the time stamping for each system oscillation matches accurately.

3.3.3 MBES Wreck Verification



Two lines in opposite directions were run over a wreck to verify the previous multibeam calibration.



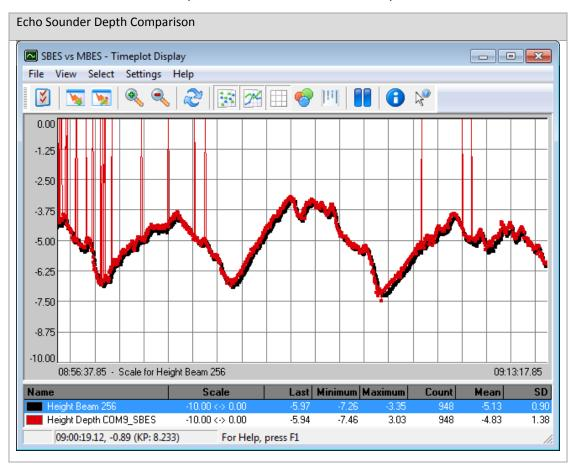
3.3.3 Single Beam Echo Sounders

			Notes
Equipment	Knudsen 3	20M	
Software	NA		
High Frequency	N/A	kHz	
Low Frequency	250	kHz	
Offset (Transducer to waterline)	1.253	m	
Sound Velocity Value in SBES Unit	1500	m/s	
Sound Velocity Value in QINSy driver	1500	m/s	

Bar Check

The single beam echo sounder was calibrated using the standard 'bar check' routine. This technique involves the lowering of a reflective surface, capable of reflecting the acoustic pulse and creating an echo return, to a known depth, relative to the sea surface. Firstly, an SVP dip is acquired to derive the mean velocity through the water column and the derived value is then entered into the navigation software or directly into the echo sounder interface. The 'bar' is then lowered directly below the transducer and held typically 1 to 2m below the transducer. A note of the actual depth is recorded against the observed echo sounder reading. The draft can then be set accordingly.

During mobilisation the depth of the Single beam echo sounder was compared to the Nadir beam from the Multibeam. This comparison showed a difference in depth of less than 3cm.





During survey operations the draft of the single beam echo sounder will be periodically measured.

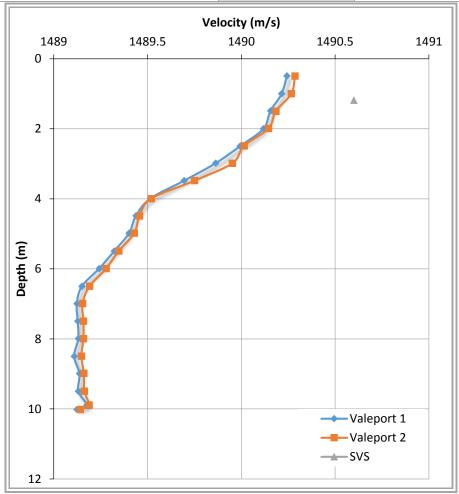
3.4 Sound Velocity Profile and Sensors

Sound Velocity Measurement	Model	Serial No.	Calibration Date		Recorded Format
SVP1	Valeport Mini SVP	43265	18/06/2013		QINSy .db
SVP2	Valeport Mini SVP	48009	09/09/2014	*Spare	QINSy .db
MBES SVS	RESON SVS 70	4709032	11/04/2014	For beam steering	QINSy .db

Sound velocity measurement systems are subject to a 24month factory calibration cycle.

3.4.1 Sound Velocity Profile and Sensor Validation

Location	Liverpool Canada Dock				
Vessel	Chartwell SVP System 1 Valeport Mini SVP				
Date of Collection	15/05/2015	15/05/2015 SVP System 2			
		SVS System	RESON SVS 70		





3.5 Subsurface Positioning

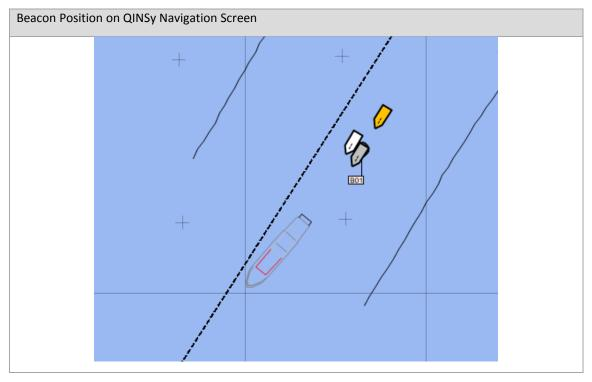
Subsurface Positioning	Model	Control Software Version	Beacons	Recorded Format
System	Sonardyne Scout	Ranger	WSM	.qpd

To following WSM6 beacons were available during the project. The table also presents the applied interrogation settings:

Mode	l Asset No.	Serial No	Interrogate Setting	Power	Gain
WSM	SUR0224	274028-008	B2	High	Low
WSM	SUR0129	260924-010	B2	High	Low
WSM	SUR0158	266850-010	B2	High	Low

The USBL beacon was deployed at 10m depth over the bow and stern while alongside in Huskinsons dock. This procedure is required to check the USBL offsets, MRU orientation and USBL depth sensor.

All USBL beacons to be used during the survey operations were then subsequently deployed at the bow. All beacons gave pulse positioned depth values accurate to +/- 1m.



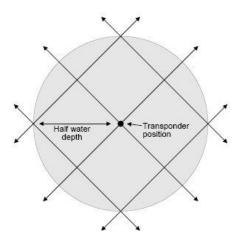
3.5.1 USBL Calibration

The Sonardyne Scout USBL system was calibrated by placing a transponder approximately 1m above the seabed, in a seabed-mounted, fixed frame. A sound velocity dip was acquired prior to the calibration and entered into the Scout software. The vessel then undertook a dynamic calibration,

A series of lines were sailed past the transducer position, starting typically 3 to 4 times the water depth from the transponder and passing within 1 times water depth, at the closest point of approach. The



data was then processed, using a least squares adjustment routine within the Sonardyne CASIUS Calibration Routine module along with QPS QINSy (as QINSy accounts for tidal changes but CASIUS doesn't), to derive the mounting alignment errors between the attitude data and the vessel mounted USBL transceiver.



Typical Box-In Calibration Routine Runline Plan

Calibration Type	Qinsy	Date	21/05/2015
Water Depth	30m	Closest Pass	30m
Vessel Speed	2m/s	DP?	No

			Offsets	
Sensor inputs	Sensor	X	Υ	Z
Position	CNAV	1.962	-0.357	4.807
Motion	POS MV	0	0	0
Heading	POS MV	0	0	0

	Pitch Correction	Roll Correction	Heading Correction
Before	0	0	0
Calculated	-2.797	-0.654	1.300
Calculated Accuracy	0.707	0.710	0.904

3.5.2 USBL Calibration Verification

Location Burbo Bank	Durba Dank	Easting	Northing
	456393	5939051	
Coordinate System	ETRS89		
Target used for Check	MBES calibration wreck		


The USBL calibration result was verified by running a survey line parallel to the wreck used for the MBES calibration. The line was run twice, in opposing directions at 4 knots both ways. The data was processed in CODA GeoSurvey, and the error in positioning the cable with the magnetometer was resolved to be between ± 1.5 m and ± 1.4 m.

To verify the USBL calibration, the online USBL navigation was used to create a side scan sonar mosaic. The data example indicates accurate USBL positioning, with the seabed features in the data lining up with adjacent data lines.

orthing	North	Easting
71 (11111)5	INOLUI	Lasting



SSS Starboard Channel Position	474529.09	5926580.40
SSS Port Channel Position	474530.59	5926581.74
Difference	1.5	1.34

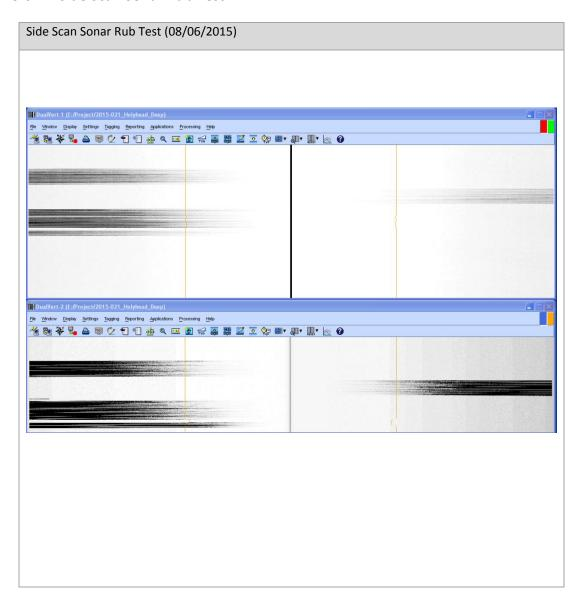




3.6 Side Scan Sonar

SSS System Used:	Klein 3000	Recorder	
SSS Operating Frequency	100/500kHz	System:	CODA DA2000
SSS Slant Range	75m	True Range of SSS Data Recorded	74m
Soft Tow or Winch?	Winch	Sweep Time of SB Data Recorded	NA
Notes			

3.6.1 Side Scan Sonar Rub Test






3.7 Sub Bottom Profilers

SBP 1 System Used: GeoAcoustics Geopulse 54	430A
Frequency	3.5KHz
Trigger Period Used	150ms
Sweep Time	140ms
Hydrophones Used?	NA
Recording System	Coda DA4G
Recorder Channel / Trigger	1
SBP Wet Tested?	Yes
Nav Source	Qinsy
Notes:	Hull mounted
SBP 2 System Used: SES AA200 Boomer Plate	with Applied Acoustics CSP1200D
Frequency / Power	150J
Trigger Period Used	250ms
Sweep Time	200ms
Hydrophones Used?	SES hydrophone 8 element
Recorder Channel / Trigger	2
SBP Wet Tested?	Yes
Nav Source	Qinsy
Notes:	Boomer plate fitted on towed catamaran.





3.8 Magnetometers

Magnetometer 1			Pressure sensor
Serial No	SUR0011	Bias	-1.64
Tow Point (Soft tow or SSS?)	Port SSS	Entered into	Database



Magnetometer 1			Pressure sensor
Gradiometer setup	No	Coefficient	0.016377
Notes		Entered into	Driver

Magnetometer 2			Pressure sensor
Serial No	SUR0012	Bias	-3.4
Tow Point (Soft tow or SSS?)		Entered into	Database
Gradiometer setup	No	Coefficient	0.034019
Notes	SPARE	Entered into	Driver

3.8.1 Magnetometer Pressure Sensor Verification

The magnetometers were tested on back deck to check that the sensor was recording sensible values. The factory calibration values for the pressure sensors were entered into the navigation software.

Following the USBL layback check when towing the magnetometer, the pressure sensor values were verified alongside by lowering the magnetometers to 5m below the water surface. The scale and bias results were applied to the raw voltages in QINSy online. This depth check was to check both pressure sensor functionality and that pressure sensor readings were interpreted/processed correctly to depths in the navigation software.

The pressure sensor readings on the magnetometers are an online data QC. They are not used to position the magnetometers.

4. Acquisition Software

4.1 QINSy

Version 8.10.2015.03.31	
-------------------------	--

PDF of the QINSy project database is available on request.

4.2 SSS Software

Version	Coda GeoSurvey 6.2.0
version	Coda GeoSurvey 6.2.0

4.3 SBP Software

Version Coda GeoSurvey 6.2.0	
------------------------------	--



Appendices

Appendix I: Mobilisation Revisions

Appendix II: Vessel Specification

Appendix III: POS MV Installation

Appendix IV: SVP Calibration Certificate



Appendix I

Mobilisation Revisions

Revision Number	Date of Issue	Details
01	23/06/15	



Appendix II

Vessel Specification

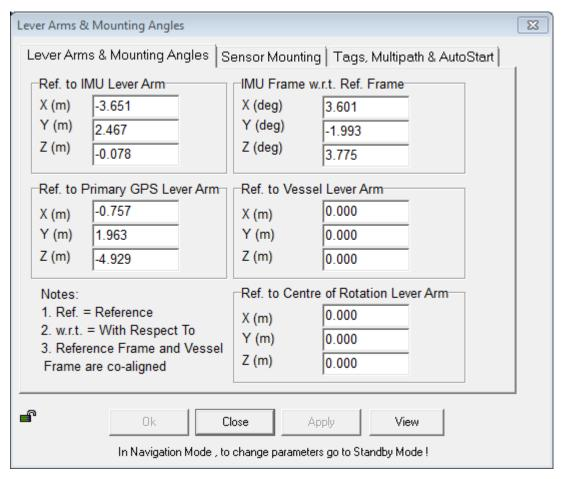
The specification sheet for MV Chartwell is available on request



Appendix III

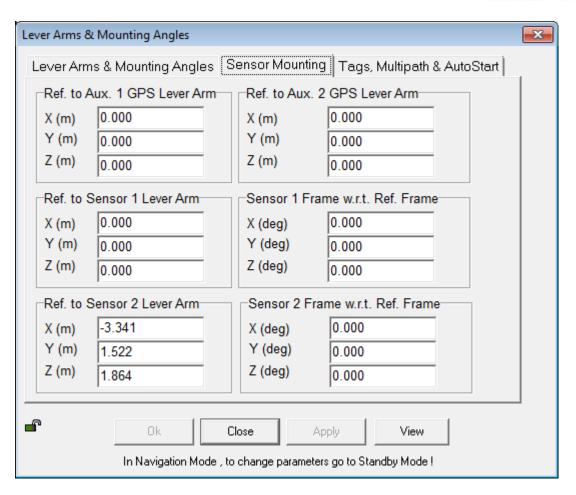
POS MV Installation

Lever Arms and Mounting Angles



Sensor Mounting







Appendix IV

SVP Calibration Certificate available on request



Appendix 2

Daily Operations Report(s)





Vessel	CH01 // Chartwell	Date	08-Jun-2015	
Contractor		Report №	1	
Client	XOD001 // Xodus Subsea			

TIMES	TIMES (UTC) Code		Diary of Operations
From	То	Code	Dialy of Operations
00:00	14:00	MOB	Vessel arrived in Holyhead and mob
14:00	15:00	MOB	Kick off and HSE meeting
15:00	00:00	MOB	Vessel mob

Weather	Weather				Environment		HSE						
Time		Ob	s. Wind (Dir/F)	Sea State	Forecast		Bagged & Disposed Ashore						
06:00	SE		2	SLGT		/			0		Today	To Date	Comments
12:00	SE		2	SLGT						Safety Meeting	1	1	
18:00	SE		3	SLGT			Туре			Tool Box Talks			
0:00:00	SE		4	SLGT	Gale Wrn.	Ν				Near Misses			
Personnel	Personnel on site Vessel		Vessel Fue	l & Fresh W	ater	Safety Incidents							
Nº of Surve	ey Crev	٧		4	Client	1	Fuel	8150	Litres	L.T.I.s			
Nº of Vesse	el Crew	v	_	3	Total	8	Water	1700	Litres	Safety Observations			

Crew List - (Full							
Names):	fick Dougal, Rob Wells, Aneka Hawkins, Greg Tandy, Pat Hannigan, Finlay Munro, Steve Dalton, Francis Farrow						
Progress Comments -							
Plan Next 24 Hrs:	Verification and survey operations						
Comments -							
Contractor Rep:							
Comments - Client							
Rep:	Previous Calibration accepted						
Defects - Vessel &							
Equipment:							
Signatures:	Contractors Rep Date						





Vessel	CH01 // Chartwell	Date	08-Jun-2015
Contractor		Report №	1
Client	XOD001 // Xodus Subsea		<u> </u>

Progress (UTC 00:00 - 24:00)								
		Unit of	Total Units	Total Units	Total Units	%		
Acquisition Code	Site/Area Name/Description	Measure	to Complete	Complete Today	Completed To Date	Complete		
WORK	Acquisition	KM LINES	448		0	0.00		

Summary of Time						
	F			To	day	Total
Status	Code Description		hh:mm	Hours	Mins	hh:mm
BK-EQUIP	Breakdown - Survey/IT					00:00
BK-VESSEL	Breakdown - Vessel					00:00
DEMOB	De-Mobilisation					00:00
DISPUTE	Disputed Time					00:00
MOB	Mobilisation			24	0	24:00
ST-CLIENT	Stand Down - Client					00:00
ST-HYDRO	Stand Down - Hydromap					00:00
TRANSIT	Transit					00:00
WORK	Acquisition					00:00
wow	Waiting on weather					00:00
WOW-PORT	Waiting on Weather - PORT					00:00
WOW-SEA	Waiting on Weather - Sea					00:00
		Totals	00:00	24	0	24:00
		DPR Checksum	Op Hrs	24	Days	1.00

Comments - Contractor Rep:				
Contractor Rep:				
Comments - Client				
Rep:				
Signatures:	Contractors Rep	 Clients Rep	 Date	





Vessel	CH01 // Chartwell	Date	09-Jun-2015
Contractor		Report №	2
Client	XOD001 // Xodus Subsea		

TIMES	MES (UTC) Code		Diary of Operations
From	To	Code	Diary of Operations
00:00	05:11	MOB	Alongside Holyhead
05:11	05:35	TRANSIT	Start of transit to site
05:35	05:47	WORK	Muster drill
05:48	06:30	TRANSIT	Continued transit and arrival at W of site
06:30	09:30	MOB	All towed gearin the water, resolved issue with hydrophone, all systems logging, SVP and verification target chosen
09:30	11:21	MOB	Acquiring verification data over wreck in SSS
11:21	12:30	MOB	Unable to verify same point on wreck - need to rerun at HW
12:30	14:03	MOB	Recover towed gear and move to start of sighting line at W of site
14:03	15:30	MOB	Sighting line upto 5m contour at HW
15:30	16:57	MOB	Acquiring verifiction lines at HW
16:57	18:51	BK-VESSEL	Hydraulics failed, towed gear recovered, pole recovered, making for Holyhead
18:51	00:00	BK-VESSEL	Alongside Holyhead

Weather				Environme	nent HSE								
Time		Obs	s. Wind (Dir/F)	Sea State	Forecast	Forecast		Bagged & Disposed Ashore					
06:00	NE		3	SLGT			Amount		0		Today	To Date	Comments
12:00	NNE	٦.	4	SLGT						Safety Meeting		1	
18:00	NNW		2	SLGT			Туре			Tool Box Talks	2	2	
0:00:00	NNE		2	SLGT	Gale Wrn.	N				Near Misses			
Personnel	on site						Vessel Fuel & Fresh Water		Safety Incidents				
Nº of Surve	ey Crew			4	Client	1 Fuel		8500	Litres	L.T.I.s			
Nº of Vessel Crew 3 Total 8 V		Water	1000	Litres	Safety Observations								

Crew List - (Full	
Names):	Mick Dougal, Rob Wells, Aneka Hawkins, Greg Tandy, Pat Hannigan, Finlay Munro, Steve Dalton, Francis Farrow
Progress Comments -	
Plan Next 24 Hrs:	Hydraulics failed, engineer to resolve issue and test system. If vericfication lines are ok then go to site and continue survey operations
Comments -	
Contractor Rep:	
Comments - Client	
Rep:	Further verification of sonar required as target points do not compare well.
Defects - Vessel &	
Equipment:	
Signatures:	Contractors Rep Date





				_
Vessel	CH01 // Chartwell	Date	09-Jun-2015	
Contractor		Report Nº	2	
Client	XOD001 // Xodus Subsea		_	

Progress (UTC 00:00 - 24:00)								
		Unit of	Total Units	Total Units	Total Units	%		
Acquisition Code	Site/Area Name/Description	Measure	to Complete	Complete Today	Completed To Date	Complete		
WORK	Acquisition	KM LINES	448		0	0.00		

Summary of Time						
						Total
Status	Code Description		hh:mm	Hours	Mins	hh:mm
BK-EQUIP	Breakdown - Survey/IT					00:00
BK-VESSEL	Breakdown - Vessel			7	3	07:03
DEMOB	De-Mobilisation					00:00
DISPUTE	Disputed Time				00:00	
MOB	Mobilisation	24:00	15	38	39:38	
ST-CLIENT	Stand Down - Client					00:00
ST-HYDRO	Stand Down - Hydromap					00:00
TRANSIT	Transit			1	6	01:06
WORK	Acquisition			0	12	00:12
WOW	Waiting on weather					00:00
WOW-PORT	Waiting on Weather - PORT					00:00
WOW-SEA	Waiting on Weather - Sea					00:00
		Totals	24:00	23	59	47:59
		DPR Checksum	Op Hrs	24	Days	2.00

Comments - Contractor Rep:			
Contractor Rep:			
Comments - Client			
Rep:			
Signatures:	Contractors Rep	Clients Rep	Date





Vessel	CH01 // Chartwell	Date	10-Jun-2015	
Contractor		Report Nº	3	
Client	XOD001 // Xodus Subsea		<u> </u>	

TIMES	(UTC)	Code	Diary of Operations
From	То	Coue	Dialy of Operations
00:00	08:00	BK-VESSEL	Alongside Holyhead
08:00	11:42	BK-VESSEL	Hydraulics engineer onboard resolving problem
11:42	13:42	MOB	Transit to 2nd wreck target for SSS verification
13:42	13:57	MOB	SVP
13:57	14:30	MOB	Running MBES lines over target
14:30	15:00	MOB	Deploying towed gear
15:00	15:30	MOB	Resolving issue with Beacon
15:30	16:48	MOB	Running SSS verification lines - weather came up, positioning of fish online difficult
16:48	17:00	MOB	Attempting to verfiy lines - unable
17:00	20:45	MOB	Running further lines in different directions - further attempts at verification failed
20:45	00:00	MOB	Various set up changes to resolve issue

Weather				Environment		HSE						
Time	Ob	s. Wind (Dir/F)	Sea State	Forecast		Bagged & I	Disposed As	hore				
00:00	06:00	NW 2	SLGT			Amount	Amount 0			Today	To Date	Comments
06:00	12:00	NW 2	SLGT						Safety Meeting		1	
12:00	18:00	NW 4/5	MOD			Туре			Tool Box Talks	2	4	
18:00:00	24:00:00	NW4	SLGT	Gale Wrn.	N				Near Misses			
Personnel on site			Vessel Fuel & Fresh Water		Safety Incidents							
Nº of Surve	y Crew		4	Client	1	Fuel Litres		L.T.I.s				
Nº of Vessel Crew 3 Total 8 V		Water		Litres	Safety Observations							

Crew List - (Full	
Names):	Mick Dougal, Rob Wells, Aneka Hawkins, Greg Tandy, Pat Hannigan, Finlay Munro, Steve Dalton, Francis Farrow
Progress Comments -	
Plan Next 24 Hrs:	Verifcation still not resolved - further attempts being made, if complete then survey operations
Comments -	
Contractor Rep:	
Comments - Client	
Rep:	
Defects - Vessel &	
Equipment:	
Signatures:	Contractors Rep Date





Vessel	CH01 // Chartwell	Date	10-Jun-2015
Contractor		Report Nº	3
Client	XOD001 // Xodus Subsea		<u> </u>

Progress (UTC 00:00 - 24:00)								
		Unit of	Total Units	Total Units	Total Units	%		
Acquisition Code	Site/Area Name/Description	Measure	to Complete	Complete Today	Completed To Date	Complete		
WORK	Acquisition	KM LINES	448		0	0.00		

Summary of Time						
			Previous	To	day	Total
Status	Code Description		hh:mm	Hours	Mins	hh:mm
BK-EQUIP	Breakdown - Survey/IT					00:00
BK-VESSEL	Breakdown - Vessel		07:03	11	42	18:45
DEMOB	De-Mobilisation					00:00
DISPUTE	Disputed Time					00:00
MOB	Mobilisation		39:39	12	18	51:57
ST-CLIENT	Stand Down - Client					00:00
ST-HYDRO	Stand Down - Hydromap					00:00
TRANSIT	Transit		01:06			01:06
WORK	Acquisition		00:12			00:12
wow	Waiting on weather					00:00
WOW-PORT	Waiting on Weather - PORT					00:00
WOW-SEA	Waiting on Weather - Sea					00:00
		Totals	48:00	24	0	72:00
		DPR Checksum	Op Hrs	24	Days	3.00

Comments -			
Comments - Contractor Rep:			
Comments - Client			
Rep:			
Signatures:	Contractors Rep	Clients Rep	Date





Vessel	CH01 // Chartwell	Date	11-Jun-2015
Contractor		Report Nº	4
Client	XOD001 // Xodus Subsea		

TIMES	(UTC)	Code	Diary of Operations
From	То	Coue	Dialy of Operations
00:00	03:17	MOB	Continued verification trials
03:17	07:56	WORK	Inshore predicted MBES infill
07:56	08:17	TRANSIT	Transit to berth
08:17	11:56	MOB	Bibby principle surveyors onboard to resolve verification issue - resolved
11:56	12:47	TRANSIT	Transit to W of site
12:47	13:47	WORK	Deploying gear and SVP
13:47	00:00	WORK	Survey operations
	·		

Weather			Environment		HSE							
Time	Ob	s. Wind (Dir/F)	Sea State	Forecast		Bagged & I	Disposed As	hore				
00:00	06:00	NE	2			Amount	100kg			Today	To Date	Comments
06:00	12:00	NE	2				General wa	iste	Safety Meeting		1	
12:00	18:00	NE	2			Туре			Tool Box Talks	2	6	
18:00:00	24:00:00	NNW	3	Gale Wrn.	N				Near Misses			
Personnel on site			Vessel Fuel & Fresh Water		Safety Incidents							
Nº of Surve	ey Crew		4	Client	1	Fuel	8325	Litres	L.T.I.s			
Nº of Vesse	el Crew		3	Total	8	Water	1250	Litres	Safety Observations			

Crew List - (Full	
•	Mick Dougal, Rob Wells, Aneka Hawkins, Greg Tandy, Pat Hannigan, Finlay Munro, Steve Dalton, Francis Farrow
Progress Comments -	Innex Dougla, Not West, Aireka Tahkana, Greg Tahay, Tat Tahinigan, Timay Wanto, Steve Dation, Transa Tahow
-	Continued survey operations
Comments -	
Contractor Rep:	
Comments - Client	
Rep:	
Defects - Vessel &	
Equipment:	
Cignaturaci	
Signatures:	Contractors Rep Date





Vessel	CH01 // Chartwell	Date	11-Jun-2015
Contractor		Report Nº	4
Client	XOD001 // Xodus Subsea		

Progress (UTC 00:00 - 24:00)								
		Unit of	Total Units	Total Units	Total Units	%		
Acquisition Code	Site/Area Name/Description	Measure	to Complete	Complete Today	Completed To Date	Complete		
WORK	Acquisition	KM LINES	448	31.5	31.5	7.03		
WORK-01	Additional Data Acquisition	KM LINES	0		0	0.00		

Summary of Time						
			Previous	То	day	Total
Status	Code Description		hh:mm	Hours	Mins	hh:mm
BK-EQUIP	Breakdown - Survey/IT					00:00
BK-VESSEL	Breakdown - Vessel		18:45			18:45
DEMOB	De-Mobilisation					00:00
DISPUTE	Disputed Time					00:00
MOB	Mobilisation		51:57	6	56	58:53
ST-CLIENT	Stand Down - Client					00:00
ST-HYDRO	Stand Down - Hydromap					00:00
TRANSIT	Transit		01:06	1	12	02:18
WORK	Acquisition		00:12	15	52	16:04
WORK-01	Additional Data Acquisition					00:00
WOW	Waiting on weather					00:00
WOW-01	Waiting on Weather - Additional work					00:00
WOW-PORT	Waiting on Weather - PORT					00:00
WOW-SEA	Waiting on Weather - Sea					00:00
•	•	Totals	72:00	24	0	96:00
		DPR Checksum	Op Hrs	24	Days	4.00

Comments -			
Contractor Rep:	<u> </u>		
Comments - Client	Ì		
Rep:			
Signatures:	Contractors Rep	Clients Rep	Date





Vessel	CH01 // Chartwell	Date	12-Jun-2015
Contractor		Report №	5
Client	XOD001 // Xodus Subsea		<u>_</u>

TIMES	TIMES (UTC) Code		Direct Constitution							
From	То	Code	Diary of Operations							
00:00	20:23	WORK	Continued survey operations							
20:23	20:56	WORK	Recovering gear due to state of weather							
20:56	22:02	TRANSIT	Transit to Holyhead							
22:02	00:00	WOW-PORT	Alongside Holyhead - WOW							

Weather	Weather				Environment		HSE					
Time	Ob	s. Wind (Dir/F)	Sea State	Forecast		Bagged & Disposed Ashore						
00:00	06:00	N 2	SLGT			Amount	0kg			Today	To Date	Comments
06:00	12:00	NNE 2	SLGT						Safety Meeting		1	
12:00	18:00	N2 to 4	SLgGT/MO			Туре			Tool Box Talks	2	8	
18:00:00	24:00:00	N 5 to 6	ROUGH	Gale Wrn.	N				Near Misses			
Personnel on site					Vessel Fuel & Fresh Water		/ater	Safety Incidents				
Nº of Surve	ey Crew		4	Client	Client 1 Fuel 70			Litres	L.T.I.s			
№ of Vessel Crew 3 Total 8			Water	950	Litres	Safety Observations						

/- !!	
Crew List - (Full	
Names):	Mick Dougal, Rob Wells, Aneka Hawkins, Greg Tandy, Pat Hannigan, Finlay Munro, Steve Dalton, Francis Farrow
Progress Comments -	
Plan Next 24 Hrs:	Alongside Holyhead - monitoring weather
Comments -	
Contractor Rep:	
Comments - Client	
Rep:	
Defects - Vessel &	
Equipment:	
Signatures:	Contractors Rep Date Date





Vessel	CH01 // Chartwell	Date	12-Jun-2015
Contractor		Report №	5
Client	XOD001 // Xodus Subsea		

Progress (UTC 00:00 - 24:00)							
		Unit of	Total Units	Total Units	Total Units	%	
Acquisition Code	Site/Area Name/Description	Measure	to Complete	Complete Today	Completed To Date	Complete	
WORK	Acquisition	KM LINES	448	75.369	106.869	23.85	

Summary of Time	e					
			Previous	То	day	Total
Status	Code Description		hh:mm	Hours	Mins	hh:mm
BK-EQUIP	Breakdown - Survey/IT					00:00
BK-VESSEL	Breakdown - Vessel		18:45			18:45
DEMOB	De-Mobilisation					00:00
DISPUTE	Disputed Time					00:00
MOB	Mobilisation		58:52			58:52
ST-CLIENT	Stand Down - Client					00:00
ST-HYDRO	Stand Down - Hydromap					00:00
TRANSIT	Transit		02:18	1	6	03:24
WORK	Acquisition		16:04	20	56	37:00
wow	Waiting on weather					00:00
WOW-PORT	Waiting on Weather - PORT			1	58	01:58
WOW-SEA	Waiting on Weather - Sea					00:00
	<u>-</u>	Totals	96:00	24	0	120:00
		DPR Checksum	Op Hrs	24	Days	5.00

Comments -			
Contractor Rep:	i e		
Comments - Client			
Rep:			
Signatures:			
	Contractors Rep	Clients Rep	Date





Vessel	CH01 // Chartwell	Date	13-Jun-2015
Contractor		Report №	6
Client	XOD001 // Xodus Subsea		

TIMES	(UTC)	Code	Discussions
From	То	Code	Diary of Operations
00:00	00:00	WOW-PORT	Waiting on weather

Weather	Weather				Environment		HSE					
Time	Ob	s. Wind (Dir/F)	Sea State	Forecast		Bagged & Disposed Ashore						
00:00	06:00	4 to 5	MOD			Amount	100kg			Today	To Date	Comments
06:00	12:00	4 to 5	MOD				General wa	iste	Safety Meeting		1	
12:00	18:00	4 to 5	MOD			Туре			Tool Box Talks		8	
18:00:00	0:00:00	4 to 5	MOD	Gale Wrn.	N				Near Misses			
Personnel on site				Vessel Fuel & Fresh Water		Safety Incidents						
Nº of Surve	ey Crew		4	Client	Client 1 Fuel		6970	Litres	L.T.I.s			
Nº of Vess	el Crew	•	3	Total	8	Water	1700	Litres	Safety Observations			

Crew List - (Full Names):	Mick Dougal, Rob Wells, Aneka Hawkins, Greg Tandy, Pat Hannigan, Finlay Munro, Steve Dalton, Francis Farrow
Progress Comments -	
Plan Next 24 Hrs:	Continue to monitor weather - potential window late evening
Comments -	
Contractor Rep:	
Comments - Client	
Rep:	
Defects - Vessel &	
Equipment:	
Signatures:	Contractors Rep Clients Rep Date





Vessel	CH01 // Chartwell	Date	13-Jun-2015
Contractor		Report Nº	6
Client	XOD001 // Xodus Subsea		<u>.</u>

Progress (UTC 00:00 -	Progress (UTC 00:00 - 24:00)									
		Unit of	Total Units	Total Units	Total Units	%				
Acquisition Code	Site/Area Name/Description	Measure	to Complete	Complete Today	Completed To Date	Complete				
WORK	Acquisition	KM LINES	448		106.87	23.85				

Summary of Time	:					
			Previ	ous	Today	Total
Status	Code Description		hh:n	m Hour	Mins	hh:mm
BK-EQUIP	Breakdown - Survey/IT					00:00
BK-VESSEL	Breakdown - Vessel		1	3:45		18:45
DEMOB	De-Mobilisation					00:00
DISPUTE	Disputed Time					00:00
MOB	Mobilisation		5	3:52		58:52
ST-CLIENT	Stand Down - Client					00:00
ST-HYDRO	Stand Down - Hydromap					00:00
TRANSIT	Transit		0	3:24		03:24
WORK	Acquisition		3	':00		37:00
WOW	Waiting on weather					00:00
WOW-PORT	Waiting on Weather - PORT		0	:58	24 0	25:58
WOW-SEA	Waiting on Weather - Sea					00:00
		Totals	12	0:00	24 0	144:00
		DPR C	necksum Op Hr		24 Days	6.00

Comments - Contractor Rep:				
Contractor Rep:				
Comments - Client				
Rep:				
Signatures:	Contractors Rep	 Clients Rep	 Date	





Vessel	CH01 // Chartwell	Date	14-Jun-2015	
Contractor		Report №	7	
Client	XOD001 // Xodus Subsea			

TIMES	(UTC)	Code	Diary of Operations
From	To	Code	Diary of Operations
00:00	10:00	WOW-PORT	Alondside Holyhead - WOW
10:00	10:15	WOW-PORT	Safety meeting
10:15	16:00	WOW-PORT	Alonngside Holyhead
16:00	16:15	WOW-PORT	Fire drill
16:15	18:42	WOW-PORT	Alongside Holyhead
18:42	19:51	TRANSIT	Transit to site
19:51	21:00	WORK	All gear deployed, SVP and TBT
21:00	00:00	WORK	Commence survey operations

Weather				Environment HSE		HSE						
Time	Ob	s. Wind (Dir/F)	Sea State	Forecast		Bagged & I	Disposed As	hore				
00:00	06:00	N 4 to5	MOD			Amount	0kg			Today	To Date	Comments
06:00	12:00	4 to 5	MOD						Safety Meeting	1	2	
12:00	18:00	N 3	MOD			Туре			Tool Box Talks	2	10	
18:00:00	0:00:00	N 2 to 3	SLGT	Gale Wrn.					Near Misses			
Personnel o	Personnel on site			Vessel Fue	l & Fresh W	ater	Safety Incidents					
Nº of Surve	y Crew		4	Client	1	Fuel	7670	Litres	L.T.I.s			
Nº of Vesse	el Crew		3	Total	8	Water	1500	Litres	Safety Observations			

Crew List - (Full	
Names):	Mick Dougal, Rob Wells, Aneka Hawkins, Greg Tandy, Pat Hannigan, Finlay Munro, Steve Dalton, Francis Farrow
Progress Comments -	
Plan Next 24 Hrs:	Continued survey operations within available weather window - monitor weather.
Comments -	
Contractor Rep:	
Comments - Client	
Rep:	
Defects - Vessel &	
Equipment:	
Signatures:	
	Contractors Rep Date





Vessel	CH01 // Chartwell	Date	14-Jun-2015
Contractor		Report №	7
Client	XOD001 // Xodus Subsea		

Progress (UTC 00:00 - 24:00)									
		Unit of	Total Units	Total Units	Total Units	%			
Acquisition Code	Site/Area Name/Description	Measure	to Complete	Complete Today	Completed To Date	Complete			
WORK	Acquisition	KM LINES	448	5.663	112.533	25.12			

Summary of Time						
			Previous	To	day	Total
Status	Code Description		hh:mm	Hours	Mins	hh:mm
BK-EQUIP	Breakdown - Survey/IT					00:00
BK-VESSEL	Breakdown - Vessel		18:45			18:45
DEMOB	De-Mobilisation					00:00
DISPUTE	Disputed Time					00:00
MOB	Mobilisation		58:52			58:52
ST-CLIENT	Stand Down - Client					00:00
ST-HYDRO	Stand Down - Hydromap					00:00
TRANSIT	Transit		03:24	1	9	04:33
WORK	Acquisition		37:00	4	9	41:09
WOW	Waiting on weather					00:00
WOW-PORT	Waiting on Weather - PORT		01:58	18	42	20:40
WOW-SEA	Waiting on Weather - Sea					00:00
		Totals	120:00	24	0	144:00
		DPR Checksum	Op Hrs	24	Days	6.00

Comments - Contractor Rep:			
Contractor Rep:	<u> </u>		
Comments - Client			
Rep:	_		
Signatures:	Contractors Rep	Clients Rep	Date





Vessel	CH01 // Chartwell	Date	15-Jun-2015
Contractor		Report Nº	8
Client	XOD001 // Xodus Subsea		

TIMES	(UTC)	Code	Diary of Operations
From	То	Code	Diary of Operations
00:00	00:00	WORK	Continued survey operations
	·		

Weather	Weather			Environme	nt	HSE						
Time	Ob	s. Wind (Dir/F)	Sea State	Forecast	Forecast		Bagged & Disposed Ashore					
00:00	06:00	S 2	CALM			Amount	0kg			Today	To Date	Comments
06:00	12:00	SE 2 to 3	CALM/SLG						Safety Meeting		2	Improve
12:00	18:00	SSW 2 to 3	CALM/SLG			Туре			Tool Box Talks	2	12	housekeeping, refit
18:00	00:00	S 2 to3	CALM/SLG	Gale Wrn.	N				Near Misses			guard chains, tie T-
Personnel	Personnel on site			Vessel Fuel & Fresh Water		Safety Incidents			count better,			
Nº of Surve	ey Crew		4	Client	1	Fuel	6990	Litres	L.T.I.s			threaded bar on
Nº of Vess	el Crew		3	Total	8	Water	1000	Litres	Safety Observations	4	4	machine rack sorted

Crew List - (Full	
Names):	Mick Dougal, Rob Wells, Aneka Hawkins, Greg Tandy, Pat Hannigan, Finlay Munro, Steve Dalton, Francis Farrow
Progress Comments -	
Plan Next 24 Hrs:	Continue survey operations - weather expected to come up midday - continue to monitor
Comments -	
Contractor Rep:	
Comments - Client	
Rep:	Fire Drill carried out 14/06/2015
Defects - Vessel &	
Equipment:	
Signatures:	Contractors Rep Date





Vessel	CH01 // Chartwell	Date	15-Jun-2015
Contractor		Report Nº	8
Client	XOD001 // Xodus Subsea		<u> </u>

Progress (UTC 00:00 - 24:00)									
		Unit of	Total Units	Total Units	Total Units	%			
Acquisition Code	Site/Area Name/Description	Measure	to Complete	Complete Today	Completed To Date	Complete			
WORK	Acquisition	KM LINES	448	95.968	208.498	46.54			
WORK-01	Additional Data Acquisition	KM LINES	0		0	0.00			

Summary of Time						
			Previous	Today		Total
Status	Code Description		hh:mm	Hours	Mins	hh:mm
BK-EQUIP	Breakdown - Survey/IT					00:00
BK-VESSEL	Breakdown - Vessel		18:45			18:45
DEMOB	De-Mobilisation					00:00
DISPUTE	Disputed Time					00:00
MOB	Mobilisation		58:52			58:52
ST-CLIENT	Stand Down - Client					00:00
ST-HYDRO	Stand Down - Hydromap					00:00
TRANSIT	Transit		04:33			04:33
WORK	Acquisition		41:09	24	0	65:09
WORK-01	Additional Data Acquisition					00:00
WOW	Waiting on weather					00:00
WOW-01	Waiting on Weather - Additional work					00:00
WOW-PORT	Waiting on Weather - PORT		44:40			44:40
WOW-SEA	Waiting on Weather - Sea					00:00
		Totals	168:00	24	0	192:00
		DPR Checksum	Op Hrs	24	Days	8.00

Comments -			
Contractor Rep:			
Comments - Client			
Rep:			
Signatures:	Contractors Rep	Clients Rep	 Date





Vessel	CH01 // Chartwell	Date	16-Jun-2015
Contractor		Report Nº	9
Client	XOD001 // Xodus Subsea		

TIMES	(UTC)	Code	Diary of Operations
From	То	Code	Diary of Operations
00:00	11:01	WOW	Continued survey operations
11:01	11:37	WORK	All gear recovered - TBT
11:37	12:37	TRANSIT	Transit to Holyhead
12:37	00:00	WOW-PORT	Alongside Holyhead - WOW
		_	

Weather	Weather				Environme	nt		HSE				
Time	Ob	s. Wind (Dir/F)	Sea State	Forecast		Bagged & [Disposed As	hore				
00:00	06:00	SSW 2 to 3	SLGT			Amount	0kg			Today	To Date	Comments
06:00	12:00	SW 3 to 4	SLGT - MO						Safety Meeting		2	
12:00	18:00	WNW 4 to 5	MOD			Туре			Tool Box Talks	1	13	
18:00	00:00	WNW 4 to 5	MOD	Gale Wrn.	N	1			Near Misses			
Personnel	Personnel on site				Vessel Fuel & Fresh Water		Safety Incidents					
Nº of Surve	ey Crew		4	Client	1	Fuel		Litres	L.T.I.s			
Nº of Vess	el Crew		3	Total	8	Water		Litres	Safety Observations		4	

Crew List - (Full	
Names):	Mick Dougal, Rob Wells, Aneka Hawkins, Greg Tandy, Pat Hannigan, Finlay Munro, Steve Dalton, Francis Farrow
Progress Comments -	
Plan Next 24 Hrs:	WOW - monitoring weather
Comments -	
Contractor Rep:	
Comments - Client	
Rep:	
Defects - Vessel &	
Equipment:	
Signatures:	Contractors Rep Date





Vessel	CH01 // Chartwell	Date	16-Jun-2015	
Contractor		Report Nº	9	
Client	XOD001 // Xodus Subsea			

Progress (UTC 00:00 - 24:00)									
		Unit of	Total Units	Total Units	Total Units	%			
Acquisition Code	Site/Area Name/Description	Measure	to Complete	Complete Today	Completed To Date	Complete			
WORK	Acquisition	KM LINES	448	44.402	252.902	56.45			
WORK-01	Additional Data Acquisition	KM LINES	0		0	0.00			

Summary of Time						
					day	Total
Status	Code Description		hh:mm	Hours	Mins	hh:mm
BK-EQUIP	Breakdown - Survey/IT					00:00
BK-VESSEL	Breakdown - Vessel		18:45			18:45
DEMOB	De-Mobilisation					00:00
DISPUTE	Disputed Time				00:00	
MOB	Mobilisation		58:52			58:52
ST-CLIENT	Stand Down - Client					00:00
ST-HYDRO	Stand Down - Hydromap					00:00
TRANSIT	Transit		04:33	1	0	05:33
WORK	Acquisition		65:09	0	36	65:45
WORK-01	Additional Data Acquisition					00:00
WOW	Waiting on weather			11	1	11:01
WOW-01	Waiting on Weather - Additional work					00:00
WOW-PORT	Waiting on Weather - PORT		44:40	11	23	56:03
WOW-SEA	Waiting on Weather - Sea					00:00
·		Totals	192:00	24	0	216:00
		DPR Checksum	Op Hrs	24	Days	9.00

Comments -			
Contractor Rep:			
Comments - Client			
Rep:			
Signatures:	Contractors Rep	Clients Rep	Date





Vessel	CH01 // Chartwell	Date	17-Jun-2015
Contractor		Report №	10
Client	XOD001 // Xodus Subsea		

TIMES From	(UTC) To	Code	Diary of Operations
00:00	00:00	WOW-PORT	Alongside Holyhead

Weather				Environment		HSE						
Time	Ob	s. Wind (Dir/F)	Sea State	Forecast		Bagged & Disposed Ashore						
00:00	06:00	WSW 3 to 4	MOD			Amount	100kg			Today	To Date	Comments
06:00	12:00	WSW 3 to 4	MOD				General wa	iste	Safety Meeting		2	
12:00	18:00	NW 3 to 4	MOD			Туре			Tool Box Talks		13	
18:00	00:00	NW 3 to 4	MOD	Gale Wrn.	Ν				Near Misses			
Personnel	Personnel on site			Vessel Fuel & Fresh Water		Safety Incidents						
Nº of Surve	y Crew		4	Client	1	Fuel	6200	Litres	L.T.I.s			
Nº of Vesse	el Crew		3	Total	8	Water	1700	Litres	Safety Observations		4	

Crew List - (Full	
Names):	Mick Dougal, Rob Wells, Aneka Hawkins, Greg Tandy, Pat Hannigan, Finlay Munro, Steve Dalton, Francis Farrow
Progress Comments -	
Plan Next 24 Hrs:	Monitor weather - working window expected mid-morning to midday
Comments -	
Contractor Rep:	
Comments - Client	
Rep:	
Defects - Vessel &	
Equipment:	
Signatures:	Contractors Rep Date





Vessel	CH01 // Chartwell	Date	17-Jun-2015
Contractor		Report Nº	10
Client	XOD001 // Xodus Subsea		

Progress (UTC 00:00 - 24:00)									
		Unit of	Total Units	Total Units	Total Units	%			
Acquisition Code	Site/Area Name/Description	Measure	to Complete	Complete Today	Completed To Date	Complete			
WORK	Acquisition	KM LINES	448	0	252.9	56.45			
WORK-01	Additional Data Acquisition	KM LINES	0		0	0.00			

Summary of Time						
				To	day	Total
Status	Code Description		hh:mm	Hours	Mins	hh:mm
BK-EQUIP	Breakdown - Survey/IT					00:00
BK-VESSEL	Breakdown - Vessel		18:45			18:45
DEMOB	De-Mobilisation					00:00
DISPUTE	Disputed Time				00:00	
MOB	Mobilisation	58:52			58:52	
ST-CLIENT	NT Stand Down - Client					00:00
ST-HYDRO	Stand Down - Hydromap				00:00	
TRANSIT	Transit		05:33			05:33
WORK	Acquisition		76:46			76:46
WORK-01	Additional Data Acquisition					00:00
wow	Waiting on weather					00:00
WOW-01	Waiting on Weather - Additional work					00:00
WOW-PORT	Waiting on Weather - PORT		56:03	24	0	80:03
WOW-SEA	Waiting on Weather - Sea					00:00
•	•	Totals	216:00	24	0	240:00
		DPR Checksum	Op Hrs	24	Days	10.00

Comments - Contractor Rep:				
Contractor Rep:	<u> </u>			
Comments - Client	 	 	 <u> </u>	
Rep:	<u> </u>			
Signatures:	Contractors Rep	 Clients Rep .	 Date	





Vessel	CH01 // Chartwell	Date	18-Jun-2015	
Contractor		Report Nº	11	
Client	XOD001 // Xodus Subsea			

TIMES (UTC) Code		Codo	Diary of Operations							
From	То	Code	Dialy of Operations							
00:00	07:42	WOW-PORT	Alongside Holyhead - WOW							
07:42	08:12	TRANSIT	Transit to cable route							
08:12	09:54	WORK	SVP and all gear deployed							
09:54	23:45	WORK	Continued survey operations							
23:45	00:00	WORK	Weather coming up - recovering gear							

Weather				Environment		HSE						
Time	Ob	s. Wind (Dir/F)	Sea State	Forecast F		Bagged & Disposed Ashore						
00:00	06:00	W 3 to 4	MOD		А		0kg			Today	To Date	Comments
06:00	12:00	SW 3	SLGT						Safety Meeting		2	
12:00	18:00	WSW 3	MOD			Туре			Tool Box Talks	2	15	
18:00	00:00	NW 4 to 5	MOD	Gale Wrn.	N				Near Misses			
Personnel	Personnel on site			Vessel Fue	l & Fresh W	ater	Safety Incidents					
№ of Survey Crew 4 Client 1 Fuel 5690 Litres		Litres	L.T.I.s									
Nº of Vessel Crew 3 Total 8		Water	1350	Litres	Safety Observations		4					

Crew List - (Full	
Names):	Mick Dougal, Rob Wells, Aneka Hawkins, Greg Tandy, Pat Hannigan, Finlay Munro, Steve Dalton, Francis Farrow
Progress Comments -	
Plan Next 24 Hrs:	Monitor weather
Comments -	
Contractor Rep:	
Comments - Client	
Rep:	
Defects - Vessel &	
Equipment:	
Signatures:	
	Contractors Rep Date





Vessel	CH01 // Chartwell	Date	18-Jun-2015
Contractor		Report Nº	11
Client	XOD001 // Xodus Subsea		

Progress (UTC 00:00 - 24:00)										
		Unit of	Total Units	Total Units	Total Units	%				
Acquisition Code	Site/Area Name/Description	Measure	to Complete	Complete Today	Completed To Date	Complete				
WORK	Acquisition	KM LINES	448	54.158	307.058	68.54				
WORK-01	Additional Data Acquisition	KM LINES	0		0	0.00				

Summary of Time						
		Previous Too		day	Total	
Status	Code Description		hh:mm	Hours	Mins	hh:mm
BK-EQUIP	Breakdown - Survey/IT					00:00
BK-VESSEL	Breakdown - Vessel		18:45			18:45
DEMOB	De-Mobilisation					00:00
DISPUTE	Disputed Time					00:00
MOB	Mobilisation		58:52			58:52
ST-CLIENT	Stand Down - Client					00:00
ST-HYDRO	Stand Down - Hydromap					00:00
TRANSIT	Transit		05:33	0	30	06:03
WORK	Acquisition		76:46	15	48	92:34
WORK-01	Additional Data Acquisition					00:00
WOW	Waiting on weather					00:00
WOW-01	Waiting on Weather - Additional work					00:00
WOW-PORT	Waiting on Weather - PORT		80:03	7	42	87:45
WOW-SEA	Waiting on Weather - Sea					00:00
•	•	Totals	240:00	24	0	264:00
		DPR Checksum	Op Hrs	24	Days	11.00

Comments - Contractor Rep:				
Contractor Rep:	<u> </u>			
Comments - Client	 	 	 <u> </u>	
Rep:	<u> </u>			
Signatures:	Contractors Rep	 Clients Rep .	 Date	





Vessel	CH01 // Chartwell	Date	19-Jun-2015
Contractor		Report №	12
Client	XOD001 // Xodus Subsea		

TIMES	(UTC)	Code	Diary of Operations						
From	То	Code	Dial y di Operations						
00:00	00:39	WORK	Transit to Holyhead						
00:39	11:18	WOW-PORT	Alongside Holyhead - WOW						
11:18	11:39	TRANSIT	Transit to Cable Route						
11:39	12:24	WORK	All gear deployed						
12:24	15:42	WORK	Survey operations around cable route						
15:42	00:00	WORK	Moved to west export cable route and continue survey operations						

Weather				Environment		HSE						
Time	Ob	s. Wind (Dir/F)	Sea State	Forecast	Forecast E		Bagged & Disposed Ashore					
00:00	06:00	NW 3 to 4	MOD		А		100kg			Today	To Date	Comments
06:00	12:00	WNW 3	SLGT				General wa	iste	Safety Meeting		2	
12:00	18:00	W 2 to 3	SLGT			Туре			Tool Box Talks	2	17	
18:00	00:00	S 2 to 3	SLGT	Gale Wrn.	Ν				Near Misses			
Personnel	Personnel on site			Vessel Fue	l & Fresh W	ater	Safety Incidents					
Nº of Surve	y Crew	w 4 Client 1 Fuel 5020 Litres		L.T.I.s								
Nº of Vesse	№ of Vessel Crew 3 Total 8 Water 950 Litres		Litres	Safety Observations		4						

Crew List - (Full	
Names):	Mick Dougal, Rob Wells, Aneka Hawkins, Greg Tandy, Pat Hannigan, Steve Dalton, Francis Farrow, Eddie Owen
Progress Comments -	
Plan Next 24 Hrs:	Crew change: Finlay Munro off, Eddie Owen on - Continued survey operations - monitor weather
Comments -	
Contractor Rep:	
Comments - Client	
Rep:	
Defects - Vessel &	
Equipment:	
Signatures:	Contractors Rep





		_	
Vessel	CH01 // Chartwell	Date	19-Jun-2015
Contractor		Report Nº	12
Client	XOD001 // Xodus Subsea		

Progress (UTC 00:00 -	Progress (UTC 00:00 - 24:00)									
		Unit of	Total Units	Total Units	Total Units	%				
Acquisition Code	Site/Area Name/Description	Measure	to Complete	Complete Today	Completed To Date	Complete				
WORK	Acquisition	KM LINES	448	38.035	345.095	77.03				
WORK-01	Additional Data Acquisition	KM LINES	0		0	0.00				

Summary of Time						
		Previous	To	day	Total	
Status	Code Description		hh:mm	Hours	Mins	hh:mm
BK-EQUIP	Breakdown - Survey/IT					00:00
BK-VESSEL	Breakdown - Vessel		18:45			18:45
DEMOB	De-Mobilisation					00:00
DISPUTE	Disputed Time					00:00
MOB	Mobilisation	58:52			58:52	
ST-CLIENT	Stand Down - Client				00:00	
ST-HYDRO	Stand Down - Hydromap					00:00
TRANSIT	Transit		06:03	0	21	06:24
WORK	Acquisition		92:34	12	59	105:33
WORK-01	Additional Data Acquisition					00:00
WOW	Waiting on weather					00:00
WOW-01	Waiting on Weather - Additional work					00:00
WOW-PORT	Waiting on Weather - PORT	87:45	10	42	98:27	
WOW-SEA	Waiting on Weather - Sea					00:00
•	•	Totals	264:00	24	2	288:02
		DPR Checksum	Op Hrs	24	Days	12.00

Comments - Contractor Rep:				
Contractor Rep:	<u> </u>			
Comments - Client	 	 	 <u> </u>	
Rep:	<u> </u>			
Signatures:	Contractors Rep	 Clients Rep .	 Date	





Vessel	CH01 // Chartwell	Date	20-Jun-2015
Contractor		Report №	13
Client	XOD001 // Xodus Subsea		

TIMES (UTC)		Code	Diary of Operations					
From	То	Code	Dial y of Operations					
00:00	20:39	WORK	Continued survey operations					
20:39	22:18	WORK	Export corridor and PDA complete - mob soft tow for inshore cable route					
22:18	00:00	WORK	Survey operations up to 5m contour					

Weather				Environment		HSE						
Time	Ob	s. Wind (Dir/F)	Sea State	Forecast		Bagged & Disposed Ashore						
00:00	06:00	W 2 to 3	SLGT			Amount	0kg			Today	To Date	Comments
06:00	12:00	S 2	SLGT						Safety Meeting		2	
12:00	18:00	SSW 2 to 3	SLGT			Туре			Tool Box Talks	2	19	
18:00	00:00	W 3	SLGT	Gale Wrn.	N				Near Misses			
Personnel	Personnel on site			Vessel Fue	l & Fresh W	ater	Safety Incidents					
Nº of Surve	y Crew		4	4 Client 1 Fuel 4420 Litres		Litres	L.T.I.s					
Nº of Vesse	l Crew	·	3	Total	8	Water	600	Litres	Safety Observations		4	

Mick Dougal, Rob Wells, Aneka Hawkins, Greg Tandy, Pat Hannigan, Steve Dalton, Francis Farrow, Eddie Owen
Continued survey operations until expect weather coming up around midnight to 0200/0300
Contractors Rep Date





Vessel	CH01 // Chartwell	Date	20-Jun-2015
Contractor		Report Nº	13
Client	XOD001 // Xodus Subsea		

Progress (UTC 00:00 - 24:00)										
		Unit of	Total Units	Total Units	Total Units	%				
Acquisition Code	Site/Area Name/Description	Measure	to Complete	Complete Today	Completed To Date	Complete				
WORK	Acquisition	KM LINES	448	68.393	413.493	92.30				
WORK-01	Additional Data Acquisition	KM LINES	0		0	0.00				

Summary of Time						
		Previous	Previous Tod		Total	
Status	Code Description		hh:mm	Hours	Mins	hh:mm
BK-EQUIP	Breakdown - Survey/IT					00:00
BK-VESSEL	Breakdown - Vessel		18:45			18:45
DEMOB	De-Mobilisation					00:00
DISPUTE	Disputed Time					00:00
MOB	Mobilisation	58:52			58:52	
ST-CLIENT	Stand Down - Client				00:00	
ST-HYDRO	Stand Down - Hydromap				00:00	
TRANSIT	Transit		06:24			06:24
WORK	Acquisition		105:34	24	0	129:34
WORK-01	Additional Data Acquisition					00:00
WOW	Waiting on weather					00:00
WOW-01	Waiting on Weather - Additional work					00:00
WOW-PORT	Waiting on Weather - PORT	98:24			98:24	
WOW-SEA	Waiting on Weather - Sea					00:00
•	•	Totals	288:00	24	0	312:00
		DPR Checksum	Op Hrs	24	Days	13.00

Comments - Contractor Rep:				
Contractor Rep:	<u> </u>			
Comments - Client	 	 	 <u> </u>	
Rep:	<u> </u>			
Signatures:	Contractors Rep	 Clients Rep .	 Date	





Vessel	CH01 // Chartwell	Date	21-Jun-2015	
Contractor		Report Nº	14	
Client	XOD001 // Xodus Subsea			

TIMES	(UTC)	Code	Diary of Operations						
From	То	Code	Dialy of Operations						
00:00	02:20	WORK	Continued survey operations - infill CR up to 5m contour						
02:20	02:44	WORK	Recovery of all gear - TBT						
02:44	03:05	TRANSIT	Transit to Holyhead						
03:05	00:00	WOW-PORT	Alongside Holyhead						

Weather			Environment		HSE							
Time	Ob	s. Wind (Dir/F)	Sea State	Forecast	Forecast B		Bagged & Disposed Ashore					
00:00	06:00	W 3 to 4	MOD		A		0kg			Today	To Date	Comments
06:00	12:00	WSW 4	MOD						Safety Meeting		2	
12:00	18:00	WSW3 to 4	MOD			Туре			Tool Box Talks	1	20	
18:00	00:00	WSW 3 to 4	MOD	Gale Wrn.	N				Near Misses			
Personnel	Personnel on site		Vessel Fue	l & Fresh W	ater	Safety Incidents						
Nº of Surve	y Crew		4	Client	1	1 Fuel 4800 Litres		L.T.I.s				
Nº of Vesse	el Crew		3	Total	8 Water 1700 Litres		Safety Observations		4			

Crew List - (Full	
•	Mick Dougal, Rob Wells, Aneka Hawkins, Greg Tandy, Simon Fowler, Steve Dalton, Francis Farrow, Karlton Ward
Progress Comments -	Waiting confirmation from office that Chartwell has finished geophys survey - 2 lines of CR MBES infill to complete if required which can be acquired during env survey. Crew change - P.Hannigan off, S. Fowler on. Eddie Owen deserted the vessel upon arrival at Holyhead without informing crew - whereabouts unknown - replaced by Karton Ward
Comments -	replaced by Karton Ward
Contractor Rep:	
Comments - Client	
Rep:	
Defects - Vessel &	
Equipment:	
Signatures:	Contractors Rep





Vessel	CH01 // Chartwell	Date	21-Jun-2015
Contractor		Report Nº	14
Client	XOD001 // Xodus Subsea		

Progress (UTC 00:00 -	Progress (UTC 00:00 - 24:00)										
		Unit of	Total Units	Total Units	Total Units	%					
Acquisition Code	Site/Area Name/Description	Measure	to Complete	Complete Today	Completed To Date	Complete					
WORK	Acquisition	KM LINES	448		413.49	92.30					
WORK-01	Additional Data Acquisition	KM LINES	0		0	0.00					

Summary of Time						
						Total
Status	Code Description		hh:mm	Hours	Mins	hh:mm
BK-EQUIP	Breakdown - Survey/IT					00:00
BK-VESSEL	Breakdown - Vessel		18:45			18:45
DEMOB	De-Mobilisation					00:00
DISPUTE	Disputed Time					00:00
MOB	B Mobilisation					58:52
ST-CLIENT	Stand Down - Client					00:00
ST-HYDRO	Stand Down - Hydromap					00:00
TRANSIT	Transit		06:24	0	21	06:45
WORK	Acquisition		129:34	2	44	132:18
WORK-01	Additional Data Acquisition					00:00
WOW	Waiting on weather					00:00
WOW-01	Waiting on Weather - Additional work					00:00
WOW-PORT	Waiting on Weather - PORT		98:24	20	55	119:19
WOW-SEA	Waiting on Weather - Sea					00:00
•	•	Totals	312:00	24	0	336:00
		DPR Checksu	m Op Hrs	24	Days	14.00

Comments - Contractor Rep:				
Contractor Rep:	<u> </u>			
Comments - Client	 	 	 <u> </u>	
Rep:	<u> </u>			
Signatures:	Contractors Rep	 Clients Rep .	 Date	





Vessel	CH01 // Chartwell	Date	22-Jun-2015	
Contractor		Report Nº	15	
Client	XOD001 // Xodus Subsea			

TIMES	TIMES (UTC) Code		Diary of Operations
From	То	Code	Dialy of Operations
00:00	12:00	WOW-PORT	Alongside Holyhead
12:00	00:00	MOB	Mobbing for benthic survey

Weather			Environment		HSE							
Time	Ob	s. Wind (Dir/F)	Sea State	Forecast	Forecast B		Bagged & Disposed Ashore					
00:00	06:00	NNW 3	SLGT		A		0kg			Today	To Date	Comments
06:00	12:00	NNW 3	SLGT						Safety Meeting		2	
12:00	18:00	N 3	SLGT			Туре			Tool Box Talks	1	21	
18:00	00:00	N 2	SLGT	Gale Wrn.	N				Near Misses			
Personnel	Personnel on site			Vessel Fue	l & Fresh W	ater	Safety Incidents					
Nº of Surve	y Crew		4	Client	1	1 Fuel 4800 Litres		L.T.I.s				
Nº of Vesse	el Crew		3	Total	8	Water 1300 Litres S		Safety Observations		4		

Crew List - (Full	
•	Mick Dougal, Rosie Atkinson, Chris Tulley, Tom Anderson, Simon Fowler, Steve Dalton, Francis Farrow, Karlton Ward
Progress Comments -	Rosie Atkinson, Chris Tulley and Tom Anderson joined the vessel - Rob Wells, Greg Tandy and Aneka Hawkins left. Continue mob for benthic survey - monitor
Plan Next 24 Hrs:	weather
Comments -	
Contractor Rep:	
Comments - Client	
Rep:	
Defects - Vessel &	
Equipment:	
Signatures:	
	Contractors Rep Date Date





Vessel	CH01 // Chartwell	Date	22-Jun-2015
Contractor		Report Nº	15
Client	XOD001 // Xodus Subsea		

Progress (UTC 00:00 - 24:00)									
		Unit of	Total Units	Total Units	Total Units	%			
Acquisition Code	Site/Area Name/Description	Measure	to Complete	Complete Today	Completed To Date	Complete			
WORK	Acquisition	KM LINES	448		413.49	92.30			
WORK-01	Additional Data Acquisition	KM LINES	0		0	0.00			

Summary of Time						
			Previous	To	day	Total
Status	Code Description		hh:mm	Hours	Mins	hh:mm
BK-EQUIP	Breakdown - Survey/IT					00:00
BK-VESSEL	Breakdown - Vessel		18:45			18:45
DEMOB	De-Mobilisation					00:00
DISPUTE	Disputed Time					00:00
MOB	Mobilisation		58:52	12	0	70:52
ST-CLIENT	Stand Down - Client					00:00
ST-HYDRO	Stand Down - Hydromap					00:00
TRANSIT	Transit		06:45			06:45
WORK	Acquisition		132:18			132:18
WORK-01	Additional Data Acquisition					00:00
WOW	Waiting on weather					00:00
WOW-01	Waiting on Weather - Additional work					00:00
WOW-PORT	Waiting on Weather - PORT		119:19	12	0	131:19
WOW-SEA	Waiting on Weather - Sea					00:00
•		Totals	336:00	24	0	360:00
		DPR Checksum	Op Hrs	24	Days	15.00

Comments - Contractor Rep:				
Contractor Rep:	<u> </u>			
Comments - Client	 	 	 <u> </u>	
Rep:	<u> </u>			
Signatures:	Contractors Rep	 Clients Rep .	 Date	





Vessel	CH01 // Chartwell	Date	23-Jun-2015	
Contractor		Report №	16	
Client	XOD001 // Xodus Subsea			

TIMES	TIMES (UTC) Code		Diary of Operations			
From	То	Coue	Diary of Operations			
00:00	08:00	MOB	Alongside Holyhead continuing mob			
08:00	08:21	WORK	Fire drill			
08:21	09:00	MOB	Continued mob			
09:00	10:00	MOB	Ken Neal onboard to describe/discuss Env survey			
10:00	13:06	MOB	Continued mob			
13:06	13:15	TRANSIT	Transit to site to attempt drop camera work on CR			
13:15	13:30	TRANSIT	ransit to Holyhead after altercation between marine crew onboard			
13:30	00:00	ST-HYDRO	Alongside Holyhead			

Weather			Environment		HSE							
Time	Ob	s. Wind (Dir/F)	Sea State	Forecast		Bagged & I	Disposed As	hore				
00:00	06:00	WNW 2	SLGT			Amount	10kg			Today	To Date	Comments
06:00	12:00	SSW 4	MOD				General wa	iste	Safety Meeting	1	3	
12:00	18:00	S 3 to 4	MOD			Type			Tool Box Talks		21	
18:00	00:00	S 3 to 4	MOD	Gale Wrn.	N				Near Misses			
Personnel o	on site					Vessel Fue	l & Fresh W	ater	Safety Incidents			
Nº of Surve	ey Crew		4	Client	1	Fuel	4074	Litres	L.T.I.s			
Nº of Vesse	el Crew		3	Total	8	Water	1300	Litres	Safety Observations		4	

Crew List - (Full	
Names):	Mick Dougal, Rosie Atkinson, Chris Tulley, Tom Anderson, Steve Dalton, Francis Farrow, Karlton Ward
Progress Comments -	Simon Fowler leaving the vessel after altercation with Steve Dalton - New skipper onbaord 24/06/2015, expected midday, potential for MBES infill and CR camera
Plan Next 24 Hrs:	drop depending on weather
Comments -	
Contractor Rep:	
Comments - Client	
Rep:	
Defects - Vessel &	
Equipment:	
Signatures:	Contractors Rep Date





Vessel	CH01 // Chartwell	Date	23-Jun-2015
Contractor		Report Nº	16
Client	XOD001 // Xodus Subsea		

Progress (UTC 00:00 - 24:00)									
		Unit of	Total Units	Total Units	Total Units	%			
Acquisition Code	Site/Area Name/Description	Measure	to Complete	Complete Today	Completed To Date	Complete			
WORK	Acquisition	KM LINES	448		413.49	92.30			
WORK-01	Additional Data Acquisition	KM LINES	0		0	0.00			

Summary of Time						
			Previous	To	day	Total
Status	Code Description		hh:mm	Hours	Mins	hh:mm
BK-EQUIP	Breakdown - Survey/IT					00:00
BK-VESSEL	Breakdown - Vessel		18:45			18:45
DEMOB	De-Mobilisation					00:00
DISPUTE	Disputed Time					00:00
MOB	Mobilisation		70:52	12	45	83:37
ST-CLIENT	Stand Down - Client					00:00
ST-HYDRO	Stand Down - Hydromap			10	30	10:30
TRANSIT	Transit		06:45	0	24	07:09
WORK	Acquisition		132:18	0	21	132:39
WORK-01	Additional Data Acquisition					00:00
WOW	Waiting on weather					00:00
WOW-01	Waiting on Weather - Additional work					00:00
WOW-PORT	Waiting on Weather - PORT		131:19			131:19
WOW-SEA	Waiting on Weather - Sea					00:00
•	•	Totals	360:00	24	0	384:00
		DPR Checks	um Op Hrs	24	Days	16.00

Comments -			
Contractor Rep:	<u> </u>		
Comments - Client	Ì		
Rep:			
Signatures:	Contractors Rep	Clients Rep	Date





Vessel	CH01 // Chartwell	Date	24-Jun-2015	
Contractor		Report №	17	
Client	XOD001 // Xodus Subsea			

TIMES	(UTC)	Code	Diary of Operations								
From	То	Code	Diary or Operations								
00:00	11:30	ST-HYDRO	Alongside Holyhead - waiting for marine crew								
11:30	12:00	WORK	Ken Neal from CMACS and Giles Simmons arrived on the vessel								
12:00	12:42	WORK	Preparing vessel for departure								
12:42	13:00	TRANSIT	Transit to CR site								
13:00	13:24	WORK	SVP, MBES set up - TBT								
13:24	14:24	WORK	MBES infill								
14:24	15:24	WORK	Pole deployment, preparing camera deployment and TBT's								
15:24	17:21	WORK	Commencing camera drops								
17:21	17:42	WORK	Recovery of pole, sea safe camera gear								
17:42	18:12	TRANSIT	Transit to Holyhead								
18:12	00:00	WOW-PORT	Alongside Holyhead - WOW								

Weather				Environment		HSE						
Time	Ob	s. Wind (Dir/F)	Sea State	Forecast		Bagged & Disposed Ashore						
00:00	06:00	SSW 5 to 6	MOD	N	N A		50kg			Today	To Date	Comments
06:00	12:00	SSW 4 to 5	MOD	Ī			General wa	iste	Safety Meeting		3	
12:00	18:00	SSW 4	MOD			Туре			Tool Box Talks	4	25	
18:00	00:00	SSW 5	MOD	Gale Wrn.					Near Misses			
Personnel	Personnel on site			Vessel Fuel & Fresh Water		Safety Incidents						
Nº of Surve	ey Crew		4	Client	1	1 Fuel 4370 Litres		L.T.I.s				
Nº of Vessel Crew 3 Total 8 Water 1700 Litres		Safety Observations		4								

o /= !!	
Crew List - (Full	
Names):	Mick Dougal, Rosie Atkinson, Chris Tulley, Steve Dalton, Francis Farrow, Karlton Ward, Ken Neal, Giles Simmons
Progress Comments -	
Plan Next 24 Hrs:	Tom Anderson off - Ken Neal and Giles Simmons on. Weather window possible from approx. 0600 to midday. Monitor weather
Comments -	
Contractor Rep:	
Comments - Client	
Rep:	
Defects - Vessel &	
Equipment:	
Signatures:	
	Contractors Rep Date Date





Vessel	CH01 // Chartwell	Date	24-Jun-2015
Contractor		Report Nº	17
Client	XOD001 // Xodus Subsea		

Progress (UTC 00:00 - 24:00)									
		Unit of	Total Units	Total Units	Total Units	%			
Acquisition Code	Site/Area Name/Description	Measure	to Complete	Complete Today	Completed To Date	Complete			
WORK	Acquisition	KM LINES	448		413.49	92.30			
WORK-01	Additional Data Acquisition	KM LINES	0		0	0.00			

Summary of Time						
			Previous	То	day	Total
Status	Code Description		hh:mm	Hours	Mins	hh:mm
BK-EQUIP	Breakdown - Survey/IT					00:00
BK-VESSEL	Breakdown - Vessel		18:45			18:45
DEMOB	De-Mobilisation					00:00
DISPUTE	Disputed Time					00:00
MOB	Mobilisation		83:37			83:37
ST-CLIENT	Stand Down - Client					00:00
ST-HYDRO	Stand Down - Hydromap		10:30	11	30	22:00
TRANSIT	Transit		07:09	0	48	07:57
WORK	Acquisition		132:39	5	54	138:33
WORK-01	Additional Data Acquisition					00:00
WOW	Waiting on weather					00:00
WOW-01	Waiting on Weather - Additional work					00:00
WOW-PORT	Waiting on Weather - PORT		131:19	5	48	137:07
WOW-SEA	Waiting on Weather - Sea					00:00
•	•	Totals	384:00	24	0	408:00
		DPR Checksum	Op Hrs	24	Days	17.00

Comments -	
Contractor Rep:	5 camera drops complete
Comments - Client	
Rep:	
Signatures:	Contractors Rep





Vessel	CH01 // Chartwell	Date	25-Jun-2015
Contractor		Report №	18
Client	XOD001 // Xodus Subsea		

TIMES	(UTC)	Code	Diary of Operations
From	То	Coue	Dialy of Operations
00:00	05:03	WOW-PORT	Alongside Holyhead -wow
05:03	05:21	TRANSIT	Transit to site
05:21	09:00	WORK	Continued survey operations - camera drops
09:00	11:09	WORK	Change camera to grab
11:09	11:21	TRANSIT	Transit to grab location
11:21	13:18	WORK	Continued survey operations - grabs
13:18	13:48	WORK	Rerigging camera
13:48	15:06	WORK	Attempt survey ops with camera, defeated by tide
15:06	15:33	WORK	Recover gear
15:33	16:06	TRANSIT	Transit to Holyhead
16:06	00:00	WOW-PORT	Alongside Holyhead
	·		

Weather				Environment		HSE						
Time	Ob	s. Wind (Dir/F)	Sea State	Forecast		Bagged & Disposed Ashore						
00:00	06:00	SSW 4 to 5	MOD		Δ		0kg			Today	To Date	Comments
06:00	12:00	SSW 4	MOD	I					Safety Meeting		3	
12:00	18:00	S 4	MOD			Туре			Tool Box Talks	7	32	
18:00	00:00	S 4	MOD	Gale Wrn.	N				Near Misses			
Personnel	Personnel on site			Vessel Fuel & Fresh Water		Safety Incidents						
Nº of Surve	ey Crew		4	Client	1	1 Fuel 4000 Litres		Litres	L.T.I.s			
Nº of Vessel Crew 3 Total 8 W		Water	1000	Litres	Safety Observations	2	6					

Crew List - (Full	
Names):	Mick Dougal, Rosie Atkinson, Chris Tulley, Steve Dalton, Francis Farrow, Karlton Ward, Ken Neal, Giles Simmons
Progress Comments -	
Plan Next 24 Hrs:	
Comments -	
Contractor Rep:	
Comments - Client	
Rep:	Vessel working 12hr/day because of requirement to use all available manpower to deploy/recover camera and grab sampler
Defects - Vessel &	
Equipment:	
Signatures:	Contractors Rep Date





Vessel	CH01 // Chartwell	Date	25-Jun-2015
Contractor		Report Nº	18
Client	XOD001 // Xodus Subsea		

Progress (UTC 00:00 - 24:00)								
		Unit of	Total Units	Total Units	Total Units	%		
Acquisition Code	Site/Area Name/Description	Measure	to Complete	Complete Today	Completed To Date	Complete		
WORK	Acquisition	KM LINES	448		413.49	92.30		
WORK-01	Additional Data Acquisition	KM LINES	0		0	0.00		

Summary of Time						
			Previous	To	day	Total
Status	Code Description		hh:mm	Hours	Mins	hh:mm
BK-EQUIP	Breakdown - Survey/IT					00:00
BK-VESSEL	Breakdown - Vessel		18:45			18:45
DEMOB	De-Mobilisation					00:00
DISPUTE	Disputed Time					00:00
MOB	Mobilisation		83:37			83:37
ST-CLIENT	Stand Down - Client					00:00
ST-HYDRO	Stand Down - Hydromap		22:00			22:00
TRANSIT	Transit		07:57	1	3	09:00
WORK	Acquisition		138:33	10	0	148:33
WORK-01	Additional Data Acquisition					00:00
WOW	Waiting on weather					00:00
WOW-01	Waiting on Weather - Additional work					00:00
WOW-PORT	Waiting on Weather - PORT		137:07	12	57	150:04
WOW-SEA	Waiting on Weather - Sea					00:00
•	•	Totals	408:00	24	0	432:00
		DPR Checksum	Op Hrs	24	Days	18.00

Comments - Contractor Rep:	3 camera drops complete & 5 grab locations
Comments - Client Rep:	
Signatures:	Contractors Rep Date





			<u>- </u>
Vessel	CH01 // Chartwell	Date	26-Jun-2015
Contractor		Report №	19
Client	XOD001 // Xodus Subsea		<u>, </u>

TIMES	(UTC)	Code	Diary of Operations
From	To	code	Diary of Operations
00:00	10:00	WOW-PORT	Alongside Holyhead
10:00	12:00	WOW-PORT	Party Chief handover, Mick Dougal depart
12:00	14:00	WOW-PORT	Deployment procedures planning and review
14:00	16:00	WOW-PORT	Equipment maintenance and project admin, vessel maintenance
16:00	18:00	WOW-PORT	Camera frame modifications
18:00	00:00	WOW-PORT	Alongside Holyhead

Weather			Environment		HSE							
Time	Ob	s. Wind (Dir/F)	Sea State	Forecast		Bagged &	Disposed As	hore				
				S or SW 4 o	or 5, 6 at	Amount	4kg			Today	To Date	Comments
				times. Sligh	nt or		Plastics, Fo	od and	Safety Meeting		3	
				moderate.		Туре	Domestic v	vaste	Tool Box Talks		32	
				Gale Wrn.	N				Near Misses			
Personnel on site			Vessel Fuel & Fresh Water		Safety Incidents							
Nº of Surve	ey Crew	Crew 5 Client 1 Fuel 4000 Litres		Litres	L.T.I.s							
Nº of Vesse	el Crew	_	3	Total	9	Water	950	Litres	Safety Observations		6	

Crew List - (Full				
Names):	Nick Bowley, Mick Dougal, Rosie Atkin	son, Chris Tulley, Steve Dalton, Francis Farrow, Karltor	i Ward, Ken Neal, Giles Simmons	
Progress Comments -				
Plan Next 24 Hrs:	Waiting on weather and party chief ch	ange over today. Plan to sail at 0400Z tomorrow morr	ing to continue benthic work scope.	
Comments -				
Contractor Rep:				
Comments - Client				
Rep:				
Defects - Vessel &				
Equipment:				
Signatures:	Contractors Ren	Clients Ren	Date	





Vessel	CH01 // Chartwell	Date	26-Jun-2015	
Contractor		Report Nº	19	
Client	XOD001 // Xodus Subsea			

Progress (UTC 00:00 - 24:00)								
		Unit of	Total Units	Total Units	Total Units	%		
Acquisition Code	Site/Area Name/Description	Measure	to Complete	Complete Today	Completed To Date	Complete		
WORK	Acquisition	KM LINES	448		413.49	92.30		
WORK-01	Additional Data Acquisition	KM LINES	0		0	0.00		

Summary of Time						
			Previous	To	day	Total
Status	Code Description		hh:mm	Hours	Mins	hh:mm
BK-EQUIP	Breakdown - Survey/IT					00:00
BK-VESSEL	Breakdown - Vessel		18:45			18:45
DEMOB	De-Mobilisation					00:00
DISPUTE	Disputed Time					00:00
MOB	Mobilisation		83:37			83:37
ST-CLIENT	Stand Down - Client					00:00
ST-HYDRO	Stand Down - Hydromap		22:00			22:00
TRANSIT	Transit		09:00			09:00
WORK	Acquisition		148:33			148:33
WORK-01	Additional Data Acquisition					00:00
wow	Waiting on weather					00:00
WOW-01	Waiting on Weather - Additional work					00:00
WOW-PORT	Waiting on Weather - PORT		150:04	24	0	174:04
WOW-SEA	Waiting on Weather - Sea					00:00
		Totals	432:00	24	0	456:00
		DPR Checksum	Op Hrs	24	Days	19.00

Comments -			
Contractor Rep:			
Comments - Client			
Rep:			
Signatures:	Contractors Rep	Clients Rep	Date





Vessel	CH01 // Chartwell	Date	27-Jun-2015
Contractor		Report Nº	20
Client	XOD001 // Xodus Subsea		•

TIMES	TIMES (UTC) Code		Diary of Operations
From	То	Code	Diary of Operations
00:00	04:00	WOW-PORT	Alongside Holyhead
04:00	05:00	WORK	Depart Holyhead, transit to site
05:00	05:21	WORK	TBT, deploy USBL pole
05:21	06:15	WORK	TBT, deploy camera and begin benthic operations
06:15	06:30	BK-EQUIP	Breakdown, camera lamp malfunction
06:30	08:57	WORK	Continue camera operations
08:57	09:30	WORK	Camera operations no longer possible in PDA due to weather and tidal conditions, transit to site 38
09:30	09:45	WORK	Conference call
09:45	10:36	WORK	Camera drop at site 38, transit to site 39
10:36	10:45	WORK	Camera drop at site 39
10:45	11:12	WORK	Recover USBL pole, transit inshore to site 37
11:12	11:27	WORK	TBT to switch to DAY grab ops
11:27	11:36	WORK	DAY grab deployed and unsuccessful after 3 attempts
11:36	12:00	WORK	Switch to HAMON grab. 4 unsuccessful attempts
12:00	12:21	WORK	Weather to poor to continue operations, transit to Holyhead
12:21	16:00	WOW-PORT	Alongside Holyhead, project and vessel admin
16:00	00:00	WOW-PORT	Alongside Holyhead, waiting on weather

Weather						Environme	ent		HSE			
Time		Obs. Wind (Dir/F)	Sea State	Forecast		Bagged & I	Disposed As	hore				
05:00	SW	4	Mod	S or SW 6-7	7	Amount		0		Today	To Date	Comments
11:00	SW	4-5	Mod	decreasing	4-5, Mod				Safety Meeting		3	Safety Obs: Survey
17:00	SW	5-6	Mod	or Rough		Туре			Tool Box Talks	3	35	room chairs to low
				Gale Wrn.	Υ				Near Misses			for desk and slip
Personnel on site		Vessel Fuel & Fresh Water		Safety Incidents			hazard in galley due					
Nº of Surve	ey Crev	v	4	Client	1	Fuel	10025	Litres	L.T.I.s			to weather
Nº of Vess	el Crew	ı	3	Total	8	Water	1200	Litres	Safety Observations	2	8	

Crew List - (Full	
Names):	Nick Bowley, Rosie Atkinson, Chris Tulley, Steve Dalton, Francis Farrow, Karlton Ward, Ken Neal, Giles Simmons
Progress Comments -	24 of 41 camera drops have been completed successfully, a further 2 were unsuccessful and need repeating. The 1 grab location today was unsuccessful, 5 successful to date. Currently 31 grab locations are required in total, pending further camera works. Waiting on weather tomorrow with an aim to continue works on Monday.
Comments -	Works of Montagy.
Contractor Rep:	
Comments - Client	
Rep:	
Defects - Vessel &	
Equipment:	None
Signatures:	Contractors Rep





Vessel	CH01 // Chartwell	Date	27-Jun-2015
Contractor		Report Nº	20
Client	XOD001 // Xodus Subsea		

Progress (UTC 00:00 - 24:00)								
		Unit of	Total Units	Total Units	Total Units	%		
Acquisition Code	Site/Area Name/Description	Measure	to Complete	Complete Today	Completed To Date	Complete		
WORK	Acquisition	KM LINES	448		413.49	92.30		
WORK-01	Additional Data Acquisition	KM LINES	0		0	0.00		

Summary of Time						
			Previous	To	day	Total
Status	Code Description		hh:mm	Hours	Mins	hh:mm
BK-EQUIP	Breakdown - Survey/IT			0	15	00:15
BK-VESSEL	Breakdown - Vessel		18:45			18:45
DEMOB	De-Mobilisation					00:00
DISPUTE	Disputed Time					00:00
MOB	Mobilisation		83:37			83:37
ST-CLIENT	Stand Down - Client					00:00
ST-HYDRO	Stand Down - Hydromap		22:00			22:00
TRANSIT	Transit		09:00			09:00
WORK	Acquisition		148:33	8	6	156:39
WORK-01	Additional Data Acquisition					00:00
WOW	Waiting on weather					00:00
WOW-01	Waiting on Weather - Additional work					00:00
WOW-PORT	Waiting on Weather - PORT		174:04	15	39	189:43
WOW-SEA	Waiting on Weather - Sea					00:00
·		Totals	456:00	24	0	480:00
		DPR Checksum	Op Hrs	24	Days	20.00

Comments -			
Contractor Rep:			
Comments - Client			
Rep:			
Signatures:	Contractors Rep	Clients Rep	Date





Vessel	CH01 // Chartwell	Date	28-Jun-2015
Contractor		Report Nº	21
Client	XOD001 // Xodus Subsea		·

TIMES	(UTC)	Code	Diary of Operations
From	То	Code	Diary of Operations
00:00	06:00	WOW-PORT	Alongside Holyhead
06:00	09:30	WOW-PORT	Project and vessel admin
09:30	09:45	WOW-PORT	Conference Call
09:45	10:00	WOW-PORT	Project and vessel admin
10:00	10:45	WOW-PORT	Weekly Safety Meeting
10:45	13:00	WOW-PORT	Tidy vessel, sort void space storage, vessel off berth to allow Bibby Athena quayside access, vessel alongside to Bibby Athena
13:00	13:45	WOW-PORT	Lunch
13:45	14:30	WOW-PORT	Excess equipment not in use craned onto quayside
14:30	16:00	WOW-PORT	Clean and tidy vessel
16:00		WOW-PORT	Bibby Athena Departs, vessel back alongside quay
16:30	00:00	WOW-PORT	Alongside Holyhead

Weather						Environme	ent		HSE			
Time	Ob	s. Wind (Dir/F)	Sea State	Forecast		Bagged & Disposed Ashore						
				F4-5 occasi	onally 3,	Amount	Amount 12kg			Today	To Date	Comments
				Increasing	F6-7 later.		Plastic, Foo	od and	Safety Meeting	1	4	
				Moderate.		Туре	Domestic		Tool Box Talks		32	
				Gale Wrn.	Υ				Near Misses			
Personnel on site		Vessel Fuel & Fresh Water		/ater	Safety Incidents							
Nº of Surve	ey Crew		4	Client	1	Fuel	9675	Litres	L.T.I.s			
Nº of Vess	el Crew		3	Total	8	Water	1700	Litres	Safety Observations		6	

Crew List - (Full	
Names):	Nick Bowley, Rosie Atkinson, Chris Tulley, Steve Dalton, Francis Farrow, Karlton Ward, Ken Neal, Giles Simmons
Progress Comments -	Plan for tomorrow is to depart Holyhead at 05:00Z to make use of the potential weather window during the day on Monday. This looks to last until mid
Plan Next 24 Hrs:	afternoon at the latest. We will commence with Grab operations in the more sheltered areas.
Comments -	
Contractor Rep:	
Comments - Client	
Rep:	
Defects - Vessel &	
Equipment:	None
Signatures:	Contractors Rep Date





Vessel	CH01 // Chartwell	Date	28-Jun-2015	
Contractor		Report Nº	21	
Client	XOD001 // Xodus Subsea			

Progress (UTC 00:00 - 24:00)						
		Unit of	Total Units	Total Units	Total Units	%
Acquisition Code	Site/Area Name/Description	Measure	to Complete	Complete Today	Completed To Date	Complete
WORK	Acquisition	KM LINES	448		413.49	92.30
WORK-01	Additional Data Acquisition	KM LINES	0		0	0.00

Summary of Time						
			Previous	Previous To		Total
Status	Code Description		hh:mm	Hours	Mins	hh:mm
BK-EQUIP	Breakdown - Survey/IT					00:00
BK-VESSEL	Breakdown - Vessel		18:45			18:45
DEMOB	De-Mobilisation					00:00
DISPUTE	Disputed Time					00:00
MOB	Mobilisation		83:37			83:37
ST-CLIENT	Stand Down - Client					00:00
ST-HYDRO	Stand Down - Hydromap		22:00			22:00
TRANSIT	Transit		09:00			09:00
WORK	Acquisition		148:33			148:33
WORK-01	Additional Data Acquisition					00:00
WOW	Waiting on weather					00:00
WOW-01	Waiting on Weather - Additional work					00:00
WOW-PORT	Waiting on Weather - PORT		174:04	24	0	198:04
WOW-SEA	Waiting on Weather - Sea					00:00
		Totals	456:00	24	0	480:00
		DPR Checksum	Op Hrs	24	Days	20.00

Comments -			
Contractor Rep:			
Comments - Client			
Rep:			
Signatures:	Contractors Rep	Clients Rep	Date





				_
Vessel	CH01 // Chartwell	Date	29-Jun-2015	
Contractor		Report Nº	22	
Client	XOD001 // Xodus Subsea			

TIMES	TIMES (UTC) Code		Diary of Operations			
From	То	Coue	Dial y di Operations			
00:00	05:00	WOW-PORT	Alongside Holyhead			
05:00	05:27	WORK	Depart Holyhead, Transit to site			
05:27	05:51	WORK	TBT's for SVP dip, USBL pole and grab deployment.			
05:51	06:21	WORK	SVP dip, deploy USBL pole, manouvre onto first grab location			
06:21	09:30	WORK	Commence Grab operations			
09:30		WORK	Conference call			
09:42		WORK	Continue Grab Ops			
11:51		WORK	ransit to breakwater, TBT's to swap grab/camera and deploy camera. Swap out gear, process samples, transit to site			
14:30		WORK	Camera Ops			
17:00		WORK	Camera ops complete, recover camera and USBL pole.			
17:12		WORK	Transit to Holyhead			
17:54	00:00	WOW-PORT	Alongside Holyhead			
Weather		_	Environment LICE			

Weather Environment			HSE									
Time	C	bs. Wind (Dir/F)	Sea State	Forecast		Bagged & D	Disposed Asl	hore				
06:00	SW	F4	slight/mod	F4-5 becom	ning 3	Amount		0		Today	To Date	Comments
11:00	SW	F4-5	slight	later, mod	becoming				Safety Meeting		4	SO: Cupboard doors
17:00	SSW	F4	slight	slight		Туре			Tool Box Talks	5	40	not secured properly
				Gale Wrn.	N				Near Misses			at sea.
Personnel	on site					Vessel Fue	& Fresh W	ater	Safety Incidents			
Nº of Surve	ey Crew		4	Client	1	Fuel	9000	Litres	L.T.I.s			
Nº of Vesse	el Crew		3	Total	8	Water	1300	Litres	Safety Observations	1	9	

Crew List - (Full					
Names):	Nick Bowley, Rosie Atkinson, Chris Tulley, Steve Dalton, Francis Farrow, Karlton Ward, Ken Neal, Giles Simmons				
Progress Comments -	Camera operations complete. Site 40 has been abandoned for both grab and camera ops due to predicted tidal stength at location. Plan for the next 24 hours is				
Plan Next 24 Hrs:	o sail around midday to continue grab operations.				
Comments -	Whilst sea state remains slight during operations, swell builds quickly and is the main issue with camera and grab deployments. Crew worked above and beyond				
Contractor Rep:	today and this resulted in the safe, successful completion of the camera operations.				
Comments - Client					
Rep:	As above noted above crew worked well and safely throughout the grab and camera operations.				
Defects - Vessel &					
Equipment:					
Signatures:					
	Contractors Rep Date Date				





Vessel	CH01 // Chartwell	Date	29-Jun-2015
Contractor		Report Nº	22
Client	XOD001 // Xodus Subsea		

Progress (UTC 00:00 -	Progress (UTC 00:00 - 24:00)						
		Unit of	Total Units	Total Units	Total Units	%	
Acquisition Code	Site/Area Name/Description	Measure	to Complete	Complete Today	Completed To Date	Complete	
WORK	Acquisition	KM LINES	448		413.49	92.30	
WORK-01	Additional Data Acquisition	KM LINES	0		0	0.00	

Summary of Time						
			Previous	Today		Total
Status	Code Description		hh:mm	Hours	Mins	hh:mm
BK-EQUIP	Breakdown - Survey/IT		00:15			00:15
BK-VESSEL	Breakdown - Vessel		18:45			18:45
DEMOB	De-Mobilisation					00:00
DISPUTE	Disputed Time					00:00
MOB	Mobilisation		83:37			83:37
ST-CLIENT	Stand Down - Client					00:00
ST-HYDRO	Stand Down - Hydromap		22:00			22:00
TRANSIT	Transit		09:00			09:00
WORK	Acquisition		156:39	12	54	169:33
WORK-01	Additional Data Acquisition					00:00
WOW	Waiting on weather					00:00
WOW-01	Waiting on Weather - Additional work					00:00
WOW-PORT	Waiting on Weather - PORT		213:43	11	6	224:49
WOW-SEA	Waiting on Weather - Sea					00:00
•	•	Totals	504:00	24	0	528:00
		DPR Checksum	Op Hrs	24	Days	22.00

Comments -				
Contractor Rep:	0 camera sites complete, 1 abandoned. 16 grab sites to attempt.			
Comments - Client				
Rep:				
Signatures:	Contractors Rep Date			





Vessel	CH01 // Chartwell	Date	30-Jun-2015
Contractor		Report Nº	23
Client	XOD001 // Xodus Subsea		

TIMES	(UTC)	Code	Diary of Operations
From	То	Code	Dialy of Operations
00:00	09:30	WOW-PORT	Alongside Holyhead, waiting on weather
09:30	09:45	WOW-PORT	Conference call
09:45	10:00	WOW-PORT	Muster drill
10:00	10:30	WOW-PORT	Crew swap out Chris Tulley for Joel Kimber, induction.
10:30	11:30	WOW-PORT	Swap over camera for Grab
11:30	11:42	WORK	Depart Holyhead, transit to site
11:42	12:00	WORK	TBTs for SVP, USBL pole and Grab deployment. SVP Dip
12:00	12:15	WORK	Transit to grab location
12:15	12:45	WORK	Grab attempt at location 12. Swell beyond safe limits and winch feeder has moving across the drum
12:45	13:21	WORK	Recover USBL pole, head inshore for extra MBES work
13:21	13:42	WORK	RAF Rescue helo training on backdeck
13:42	13:45	WORK-01	Arrive at extra MBES work location. SVP dip
13:45	17:00	WORK-01	Extra MBES work
17:00	17:15	WORK-01	MBES work complete, SVP dip, transit to Holyhead
17:15	19:00	BK-VESSEL	Alongside Holyhead, embark electrician to look at Winch feeder
19:00	00:00	BK-VESSEL	Hydraulic soft start motor failure, waiting on qualified engineer

Weather	Weather			Environment		HSE						
Time	Ol	os. Wind (Dir/F)	Sea State	Forecast		Bagged & I	Bagged & Disposed Ashore					
11:30	SW	F3-4	Slight	F2 increasir	ng F5 later.	Amount	10kg			Today	To Date	Comments
15:00	SW	F2-3	Smooth	Slight.			Plastics, Fo	od and	Safety Meeting		4	
						Туре	Domestic V	Vaste	Tool Box Talks	3	43	
				Gale Wrn.	N				Near Misses			
Personnel	on site					Vessel Fue	l & Fresh W	ater	Safety Incidents			
Nº of Surve	ey Crew		4	Client	1	Fuel	8700	Litres	L.T.I.s			
Nº of Vess	el Crew	_	3	Total	8	Water	1000	Litres	Safety Observations		9	

Crew List - (Full	
Names):	Nick Bowley, Rosie Atkinson, Joel Kimber, Steve Dalton, Francis Farrow, Karlton Ward, Ken Neal, Giles Simmons
Progress Comments -	
Plan Next 24 Hrs:	Completed extra MBES work. Waiting on hydraulics to be fixed and when fixed the plan is to sail to continue grab operations.
Comments -	
Contractor Rep:	
Comments - Client	
Rep:	
Defects - Vessel &	
Equipment:	Winch feeder is not moving across the winch drum. Hydraulic soft start motor faults.
Signatures:	Contractors Rep Date





Vessel	CH01 // Chartwell	Date	30-Jun-2015	
Contractor		Report Nº	23	
Client	XOD001 // Xodus Subsea			

Progress (UTC 00:00 -	24:00)					
		Unit of	Total Units	Total Units	Total Units	%
Acquisition Code	Site/Area Name/Description	Measure	to Complete	Complete Today	Completed To Date	Complete
WORK	Acquisition	KM LINES	448		413.49	92.30
WORK-01	Additional Data Acquisition	KM LINES	0		0	0.00

Summary of Time						
			Previous	To	day	Total
Status	Code Description		hh:mm	Hours	Mins	hh:mm
BK-EQUIP	Breakdown - Survey/IT		00:15			00:15
BK-VESSEL	Breakdown - Vessel		18:45	6	45	25:30
DEMOB	De-Mobilisation					00:00
DISPUTE	Disputed Time					00:00
MOB	Mobilisation	83:37			83:37	
ST-CLIENT	Stand Down - Client					00:00
ST-HYDRO	Stand Down - Hydromap		22:00			22:00
TRANSIT	Transit		09:00			09:00
WORK	Acquisition		169:30	2	12	171:42
WORK-01	Additional Data Acquisition			3	33	03:33
wow	Waiting on weather					00:00
WOW-01	Waiting on Weather - Additional work					00:00
WOW-PORT	Waiting on Weather - PORT		224:52	11	30	236:22
WOW-SEA	Waiting on Weather - Sea					00:00
•	·	Totals	528:00	24	0	552:00
		DPR Checksum	Op Hrs	24	Days	23.00

Comments -	
Contractor Rep:	16 grab locations remaining
Comments - Client	
Rep:	
Signatures:	Contractors Rep





Vessel	CH01 // Chartwell	Date	01-Jul-2015	
Contractor		Report №	24	
Client	XOD001 // Xodus Subsea			

TIMES	TIMES (UTC) Code		Diary of Operations
From	То	Coue	Dially Di Operations
00:00	07:30	BK-VESSEL	Alongside Holyhead
07:30	11:00	BK-VESSEL	Engineers onboard to fix Hydraulics
11:00	11:12	WORK	Deapart Holyhead
11:12	11:45	WORK	TBTs for SVP, USBL pole deployment and Grab ops
11:45	12:00	WORK	SVP Dip, USBL pole deployed
12:00		WORK	Grab sampling operations
17:27	17:36	WORK	Recover Grab and USBL pole
17:36		WORK	Transit to Holyhead
18:12	00:00	DEMOB	Alongside Holyhead

Weather				Environment		HSE						
Time	Ob	s. Wind (Dir/F)	Sea State	Forecast		Bagged & I	Disposed Asl	hore				
11:00	S	F3	Slight	F4-5, Slight	or	Amount	0kg			Today	To Date	Comments
15:00	SW	F3-4	Slight	Moderate					Safety Meeting		4	
						Туре			Tool Box Talks	3	46	
				Gale Wrn.	N				Near Misses			
Personnel	on site					Vessel Fue	l & Fresh W	ater	Safety Incidents			
Nº of Surve	ey Crew		4	Client	1	Fuel	9195	Litres	L.T.I.s			
Nº of Vesse	el Crew		3	Total	8	Water	1200	Litres	Safety Observations		9	

Crew List - (Full Names):	Nick Bowley, Rosie Atkinson, Joel Kimber, Steve Dalton, Francis Farrow, Karlton Ward, Ken Neal, Giles Simmons
Progress Comments -	
Plan Next 24 Hrs:	Benthic Survey Complete. Demob vessel tomorrow, R Atkinson, J Kimber, K Neal and F Farrow to disembark and depart for Liverpool.
Comments -	
Contractor Rep:	Good teamwork and communication from a determined team ensured safe, successful completion of the Grab operations.
Comments - Client	The survey and marine crew worked as a team throughout the survey and environmental work, which was a great asset in seeing a successful and safe
Rep:	completion of the project
Defects - Vessel &	
Equipment:	Winch feeder and hydraulics fixed
Signatures:	Contractors Rep





Vessel	CH01 // Chartwell	Date	01-Jul-2015
Contractor		Report №	24
Client	XOD001 // Xodus Subsea		

Progress (UTC 00:00 - 24:00)								
		Unit of	Total Units	Total Units	Total Units	%		
Acquisition Code	Site/Area Name/Description	Measure	to Complete	Complete Today	Completed To Date	Complete		
WORK	Acquisition	KM LINES	448		413.49	92.30		
WORK-01	Additional Data Acquisition	KM LINES	0		0	0.00		

Summary of Time						
			Previous	Today		Total
Status	Code Description		hh:mm	Hours	Mins	hh:mm
BK-EQUIP	Breakdown - Survey/IT		00:15			00:15
BK-VESSEL	Breakdown - Vessel		25:30	11	0	36:30
DEMOB	De-Mobilisation			5	48	05:48
DISPUTE	Disputed Time					00:00
MOB	Mobilisation		83:37			83:37
ST-CLIENT	Stand Down - Client					00:00
ST-HYDRO	Stand Down - Hydromap		22:00			22:00
TRANSIT	Transit		09:00			09:00
WORK	Acquisition		171:42	7	12	178:54
WORK-01	Additional Data Acquisition		03:33			03:33
wow	Waiting on weather					00:00
WOW-01	Waiting on Weather - Additional work					00:00
WOW-PORT	Waiting on Weather - PORT		236:22			236:22
WOW-SEA	Waiting on Weather - Sea					00:00
		Totals	552:00	24	0	576:00
		DPR Checksum	Op Hrs	24	Days	24.00

Comments -	
Contractor Rep:	All Grab locations attempted, survey complete
Comments - Client	
Rep:	
Signatures:	Contractors Rep Date



Signatures:

Contractors Rep .

DAILY PROGRESS REPORT

2015-021 // Holyhead Deep - CHARTWELL



Vessel	CH01 // Chartwell	Date	02-Jul-2015
Contractor		Report №	25
Client	XOD001 // Xodus Subsea		<u> </u>

TIMES (UTC) Code Diary of Operations From To 00:00 00:00 DEMOB Demobilisation of the vessel, MV Chartwell returned to Liverpool Demobilisation of the vessel, MV Chartwell returned to Liverpool Demobilisation of the vessel, MV Chartwell returned to Liverpool Demobilisation of the vessel, MV Chartwell returned to Liverpool Demobilisation of the vessel, MV Chartwell returned to Liverpool Demobilisation of the vessel, MV Chartwell returned to Liverpool Demobilisation of the vessel, MV Chartwell returned to Liverpool Demobilisation of the vessel, MV Chartwell returned to Liverpool Demobilisation of the vessel, MV Chartwell returned to Liverpool Demobilisation of the vessel, MV Chartwell returned to Liverpool Demobilisation of the vessel, MV Chartwell returned to Liverpool Demobilisation of the vessel, MV Chartwell returned to Liverpool Demobilisation of the vessel, MV Chartwell returned to Liverpool Demobilisation of the vessel, MV Chartwell returned to Liverpool Demobilisation of the vessel, MV Chartwell returned to Liverpool Demobilisation of the vessel, MV Chartwell returned to Liverpool Demobilisation of the vessel, MV Chartwell returned to Liverpool Demobilisation of the vessel, MV Chartwell returned to Liverpool Demobilisation of the vessel, MV Chartwell returned to Liverpool Demobilisation of the vessel, MV Chartwell returned to Liverpool Demobilisation of the vessel, MV Chartwell returned to Liverpool Demobilisation of the vessel, MV Chartwell returned to Liverpool Demobilisation of the vessel, MV Chartwell returned to Liverpool Demobilisation of the vessel, MV Chartwell returned to Liverpool Demobilisation of the vessel, MV Chartwell returned to Liverpool Demobilisation of the vessel, MV Chartwell returned to Liverpool Demobilisation of the vessel, MV Chartwell returned to Liverpool Demobilisation of the vessel, MV Chartwell returned to Liverpool Demobilisation of the vessel should returned to Liverpool Demobilisation of the vessel should returned to Liverpool Demobilisation o	TIMES (UTC) Code Diary of Operations From To O0:00 DEMOB Demobilisation of the vessel, MV Chartwell returned to Liverpool O0:00 DEMOB Demobilisation of the vessel, MV Chartwell returned to Liverpool O0:00 DEMOB Demobilisation of the vessel, MV Chartwell returned to Liverpool O0:00 DEMOB Demobilisation of the vessel, MV Chartwell returned to Liverpool O0:00 DEMOB Demobilisation of the vessel, MV Chartwell returned to Liverpool O0:00 DEMOB Demobilisation of the vessel, MV Chartwell returned to Liverpool O0:00 DEMOB Demobilisation of the vessel, MV Chartwell returned to Liverpool O0:00 DEMOB Demobilisation of the vessel, MV Chartwell returned to Liverpool O0:00 DEMOB Demobilisation of the vessel, MV Chartwell returned to Liverpool O0:00 DEMOB Demobilisation of the vessel, MV Chartwell returned to Liverpool O0:00 DEMOB Demobilisation of the vessel, MV Chartwell returned to Liverpool O0:00 DEMOB Demobilisation of the vessel, MV Chartwell returned to Liverpool O0:00 DEMOB Demobilisation of the vessel, MV Chartwell returned to Liverpool O0:00 DEMOB Demobilisation of the vessel, MV Chartwell returned to Liverpool O0:00 DEMOB Demobilisation of the vessel, MV Chartwell returned to Liverpool O0:00 DEMOB Demobilisation of the vessel, MV Chartwell returned to Liverpool O0:00 DEMOB Demobilisation of the vessel, MV Chartwell returned to Liverpool O0:00 DEMOB Demobilisation of the vessel, MV Chartwell returned to Liverpool O0:00 DEMOB Demobilisation of the vessel, MV Chartwell returned to Liverpool O0:00 DEMOB Demobilisation of the vessel, MV Chartwell returned to Liverpool O0:00 DEMOB Demobilisation of the vessel, MV Chartwell returned to Liverpool O0:00 DEMOB Demobilisation of the vessel, MV Chartwell returned to Liverpool O0:00 DEMOB Demobilisation of the vessel, MV Chartwell returned to Liverpool O0:00 DEMOB Demobilisation of the vessel, MV Chartwell returned to Liverpool O0:00 DEMOB Demobilisation of the vessel, MV Chartwell returned to Liverpool O0:00 DEMOB Demobilisation of the vessel, MV Chartw	Contractor		CHO1// Chartwell							Date Danast NO			25
From To Code Darry or Operations Darry or Operati	Today Toda	Client		XOD001 // Xodus Subs	sea	ea			Report N= 25				25	
From To Cook DEMOB Demobilisation of the vessel, MV Chartwell returned to Liverpool Demobilisation of the vessel, MV Chartwell returned to Liverpool Demobilisation of the vessel, MV Chartwell returned to Liverpool Demobilisation of the vessel, MV Chartwell returned to Liverpool Demobilisation of the vessel, MV Chartwell returned to Liverpool Demobilisation of the vessel, MV Chartwell returned to Liverpool Demobilisation of the vessel, MV Chartwell returned to Liverpool Demobilisation of the vessel, MV Chartwell returned to Liverpool Demobilisation of the vessel, MV Chartwell returned to Liverpool Demobilisation of the vessel, MV Chartwell returned to Liverpool Demobilisation of the vessel, MV Chartwell returned to Liverpool Demobilisation of the vessel, MV Chartwell returned to Liverpool Demobilisation of the vessel, MV Chartwell returned to Liverpool Demobilisation of the vessel, MV Chartwell returned to Liverpool Demobilisation of the vessel, MV Chartwell returned to Liverpool Demobilisation of the vessel, MV Chartwell returned to Liverpool Demobilisation of the vessel, MV Chartwell returned to Liverpool Demobilisation of the vessel, MV Chartwell returned to Liverpool Demobilisation of the vessel, MV Chartwell returned to Liverpool Demobilisation of the vessel, MV Chartwell returned to Liverpool Demobilisation of the vessel, MV Chartwell returned to Liverpool Demobilisation of the vessel, MV Chartwell returned to Liverpool Demobilisation of the vessel, MV Chartwell returned to Liverpool Demobilisation of the vessel, MV Chartwell returned to Liverpool Demobilisation of the vessel, MV Chartwell returned to Liverpool Demobilisation of the vessel, MV Chartwell returned to Liverpool Demobilisation of the vessel, MV Chartwell returned to Liverpool Demobilisation of the vessel, MV Chartwell returned to Liverpool Demobilisation of the vessel, MV Chartwell returned to Liverpool Demobilisation of the vessel, MV Chartwell returned to Liverpool Demobilisation of the vessel, MV Chartwell retu	District	=10.4=0	(
00:00 00:0	00:00 00:00 DEMOB Demobilisation of the vessel, MV Chartwell returned to Liverpool			Code						Diary o	of Operations			
Veather Ime Olbs. Wind (Dir/F) Sea State Forecast Bagged & Disposed Ashore Amount Safety Meeting Gale Wm. Type Tool Box Talks African Box	eather ne Obs. Wind (Dir/F) Sea State Forecast Bagged & Disposed Ashore Amount Safety Meeting Today To Date Amount Safety Meeting Today Today Today To Date Amount Safety Meeting Today			DEMOR	Demohilis	ation of the	ressel MV (^hartwell re	eturned to I	vernool				
Ime Obs. Wind (Dir/F) Sea State Forecast Bagged & Disposed Ashore Amount Today To Date Comments Amount Type Safety Meeting 4 Tool Box Talks A6 Near Misses Vessel Fuel & Fresh Water Safety Incidents Pof Survey Crew 4 Client 1 Fuel Litres L.T.l.s Incidents Pof Vessel Crew 3 Total 8 Water Litres Safety Observations 9 Torew List - (Full James): Nick Bowley, Rosie Atkinson, Joel Kimber, Steve Dalton, Francis Farrow, Karlton Ward, Ken Neal, Giles Simmons Nick Bowley, Rosie Atkinson, Joel Kimber, Steve Dalton, Francis Farrow, Karlton Ward, Ken Neal, Giles Simmons Today To Date Comments Safety Meeting 4 Tool Box Talks A6 Near Misses Safety Incidents Safety Incidents Safety Incidents Safety Meeting 4 Tool Box Talks A6 Near Misses Safety Incidents Safety Meeting 4 Tool Box Talks A6 Near Misses Safety Meeting 4 Tool B	me Obs. Wind (Dir/F) Sea State Forecast Bagged & Disposed Ashore Amount Today To Date Comments Amount Safety Meeting 4 Tool Box Talks 46 Near Misses rsonnel on site Of Vessel Crew 4 Client 1 Fuel Litres L.T.I.s Safety Incidents Of Vessel Crew 3 Total 8 Water Litres Safety Observations 9 we List - (Full Impes): Nick Bowley, Rosie Atkinson, Joel Kimber, Steve Dalton, Francis Farrow, Karlton Ward, Ken Neal, Giles Simmons ogress Comments - Imperior Client Process mments - Client Process mm	00.00	00.00	DEIVIOD	Demobilis	ation of the	7C33C1, 1V1V V	SHAFEWEIFTE	ctarrica to E	verpoor				
Ime Obs. Wind (Dir/F) Sea State Forecast Bagged & Disposed Ashore Amount Today To Date Comments Amount Safety Meeting 4 Tool Box Talks A6 Near Misses Vessel Fuel & Fresh Water Safety Incidents Pof Survey Crew 4 Client 1 Fuel Litres L.T.l.s Safety Observations 9 Torew List - (Full James): Nick Bowley, Rosie Atkinson, Joel Kimber, Steve Dalton, Francis Farrow, Karlton Ward, Ken Neal, Giles Simmons Nick Bowley, Rosie Atkinson, Joel Kimber, Steve Dalton, Francis Farrow, Karlton Ward, Ken Neal, Giles Simmons Today To Date Comments Safety Meeting 4 Tool Box Talks A6 Near Misses Safety Incidents Utires L.T.l.s Safety Observations 9 Safety Incidents Utires Safety Observations 9 Safety Meeting 4 Tool Box Talks A6 Near Misses Safety Incidents Utires Safety Observations 9 Safety Meeting 4 Tool Box Talks A6 Near Misses Safety Meeting 4 Tool Box Talks A6 Near Misses Safety Meeting 4 Tool Box Talks A6 Near Misses Safety Meeting 4 Tool Box Talks A6 Near Misses Safety Meeting 4 Tool Box Talks A6 Near Misses Safety Meeting 4 Tool Box Talks A6 Near Misses Safety Meeting 4 Tool Box Talks A6 Near Misses Safety Meeting 4 Tool Box Talks A6 Near Misses Safety Meeting 4 Tool Box Talks A6 Near Misses Safety Meeting 4 Tool Box Talks A6 Near Misses Safety Misses	me Obs. Wind (Dir/F) Sea State Forecast Bagged & Disposed Ashore Amount Today To Date Comments Amount Safety Meeting 4 Tool Box Talks A6 Near Misses rsonnel on site Of Vessel Crew 4 Client 1 Fuel Litres L.T.I.s Safety Incidents Of Vessel Crew 3 Total 8 Water Litres Safety Observations 9 we List - (Full Impes): Nick Bowley, Rosie Atkinson, Joel Kimber, Steve Dalton, Francis Farrow, Karlton Ward, Ken Neal, Giles Simmons ogress Comments - Imperior Client Picker Client Pick													
Ime Obs. Wind (Dir/F) Sea State Forecast Bagged & Disposed Ashore Amount Today To Date Comments Amount Safety Meeting 4 Tool Box Talks A6 Near Misses Vessel Fuel & Fresh Water Safety Incidents Pof Survey Crew 4 Client 1 Fuel Litres L.T.l.s Safety Observations 9 Torew List - (Full James): Nick Bowley, Rosie Atkinson, Joel Kimber, Steve Dalton, Francis Farrow, Karlton Ward, Ken Neal, Giles Simmons Nick Bowley, Rosie Atkinson, Joel Kimber, Steve Dalton, Francis Farrow, Karlton Ward, Ken Neal, Giles Simmons Today To Date Comments Safety Meeting 4 Tool Box Talks A6 Near Misses Safety Incidents Utires L.T.l.s Safety Observations 9 Safety Incidents Utires Safety Observations 9 Safety Meeting 4 Tool Box Talks A6 Near Misses Safety Incidents Utires Safety Observations 9 Safety Meeting 4 Tool Box Talks A6 Near Misses Safety Meeting 4 Tool Box Talks A6 Near Misses Safety Meeting 4 Tool Box Talks A6 Near Misses Safety Meeting 4 Tool Box Talks A6 Near Misses Safety Meeting 4 Tool Box Talks A6 Near Misses Safety Meeting 4 Tool Box Talks A6 Near Misses Safety Meeting 4 Tool Box Talks A6 Near Misses Safety Meeting 4 Tool Box Talks A6 Near Misses Safety Meeting 4 Tool Box Talks A6 Near Misses Safety Meeting 4 Tool Box Talks A6 Near Misses Safety Misses	me Obs. Wind (Dir/F) Sea State Forecast Bagged & Disposed Ashore Amount Today To Date Comments Amount Safety Meeting 4 Tool Box Talks A6 Near Misses rsonnel on site Of Vessel Crew 4 Client 1 Fuel Litres L.T.I.s Safety Incidents Of Vessel Crew 3 Total 8 Water Litres Safety Observations 9 we List - (Full Impes): Nick Bowley, Rosie Atkinson, Joel Kimber, Steve Dalton, Francis Farrow, Karlton Ward, Ken Neal, Giles Simmons ogress Comments - Imperior Client Picker Client Pick													
Ime Obs. Wind (Dir/F) Sea State Forecast Bagged & Disposed Ashore Amount Today To Date Comments Amount Safety Meeting 4 Tool Box Talks A6 Near Misses Vessel Fuel & Fresh Water Safety Incidents Pof Survey Crew 4 Client 1 Fuel Litres L.T.l.s Safety Observations 9 Torew List - (Full James): Nick Bowley, Rosie Atkinson, Joel Kimber, Steve Dalton, Francis Farrow, Karlton Ward, Ken Neal, Giles Simmons Nick Bowley, Rosie Atkinson, Joel Kimber, Steve Dalton, Francis Farrow, Karlton Ward, Ken Neal, Giles Simmons Today To Date Comments Safety Meeting 4 Tool Box Talks A6 Near Misses Safety Incidents Utires L.T.l.s Safety Observations 9 Safety Incidents Utires Safety Observations 9 Safety Meeting 4 Tool Box Talks A6 Near Misses Safety Incidents Utires Safety Observations 9 Safety Meeting 4 Tool Box Talks A6 Near Misses Safety Meeting 4 Tool Box Talks A6 Near Misses Safety Meeting 4 Tool Box Talks A6 Near Misses Safety Meeting 4 Tool Box Talks A6 Near Misses Safety Meeting 4 Tool Box Talks A6 Near Misses Safety Meeting 4 Tool Box Talks A6 Near Misses Safety Meeting 4 Tool Box Talks A6 Near Misses Safety Meeting 4 Tool Box Talks A6 Near Misses Safety Meeting 4 Tool Box Talks A6 Near Misses Safety Meeting 4 Tool Box Talks A6 Near Misses Safety Misses	me Obs. Wind (Dir/F) Sea State Forecast Bagged & Disposed Ashore Amount Today To Date Comments Amount Today To Date Comments													
Ime Obs. Wind (Dir/F) Sea State Forecast Bagged & Disposed Ashore Amount Today To Date Comments Amount Safety Meeting 4 Tool Box Talks A6 Near Misses Vessel Fuel & Fresh Water Safety Incidents Pof Survey Crew 4 Client 1 Fuel Litres L.T.l.s Safety Observations 9 Torew List - (Full James): Nick Bowley, Rosie Atkinson, Joel Kimber, Steve Dalton, Francis Farrow, Karlton Ward, Ken Neal, Giles Simmons Nick Bowley, Rosie Atkinson, Joel Kimber, Steve Dalton, Francis Farrow, Karlton Ward, Ken Neal, Giles Simmons Today To Date Comments Safety Meeting 4 Tool Box Talks A6 Near Misses Safety Incidents Utires L.T.l.s Safety Observations 9 Safety Incidents Utires Safety Observations 9 Safety Meeting 4 Tool Box Talks A6 Near Misses Safety Incidents Utires Safety Observations 9 Safety Meeting 4 Tool Box Talks A6 Near Misses Safety Meeting 4 Tool Box Talks A6 Near Misses Safety Meeting 4 Tool Box Talks A6 Near Misses Safety Meeting 4 Tool Box Talks A6 Near Misses Safety Meeting 4 Tool Box Talks A6 Near Misses Safety Meeting 4 Tool Box Talks A6 Near Misses Safety Meeting 4 Tool Box Talks A6 Near Misses Safety Meeting 4 Tool Box Talks A6 Near Misses Safety Meeting 4 Tool Box Talks A6 Near Misses Safety Meeting 4 Tool Box Talks A6 Near Misses Safety Misses	me Obs. Wind (Dir/F) Sea State Forecast Bagged & Disposed Ashore Amount Today To Date Comments Amount Safety Meeting 4 Tool Box Talks A6 Near Misses rsonnel on site Of Vessel Crew 4 Client 1 Fuel Litres L.T.I.s Safety Incidents Of Vessel Crew 3 Total 8 Water Litres Safety Observations 9 we List - (Full Impes): Nick Bowley, Rosie Atkinson, Joel Kimber, Steve Dalton, Francis Farrow, Karlton Ward, Ken Neal, Giles Simmons ogress Comments - Imperior Client Picker Client Pick													
Ime Obs. Wind (Dir/F) Sea State Forecast Bagged & Disposed Ashore Amount Today To Date Comments Amount Safety Meeting 4 Tool Box Talks A6 Near Misses Vessel Fuel & Fresh Water Safety Incidents Pof Survey Crew 4 Client 1 Fuel Litres L.T.l.s Safety Observations 9 Torew List - (Full James): Nick Bowley, Rosie Atkinson, Joel Kimber, Steve Dalton, Francis Farrow, Karlton Ward, Ken Neal, Giles Simmons Nick Bowley, Rosie Atkinson, Joel Kimber, Steve Dalton, Francis Farrow, Karlton Ward, Ken Neal, Giles Simmons Today To Date Comments Safety Meeting 4 Tool Box Talks A6 Near Misses Safety Incidents Utires L.T.l.s Safety Observations 9 Safety Incidents Utires Safety Observations 9 Safety Meeting 4 Tool Box Talks A6 Near Misses Safety Incidents Utires Safety Observations 9 Safety Meeting 4 Tool Box Talks A6 Near Misses Safety Meeting 4 Tool Box Talks A6 Near Misses Safety Meeting 4 Tool Box Talks A6 Near Misses Safety Meeting 4 Tool Box Talks A6 Near Misses Safety Meeting 4 Tool Box Talks A6 Near Misses Safety Meeting 4 Tool Box Talks A6 Near Misses Safety Meeting 4 Tool Box Talks A6 Near Misses Safety Meeting 4 Tool Box Talks A6 Near Misses Safety Meeting 4 Tool Box Talks A6 Near Misses Safety Meeting 4 Tool Box Talks A6 Near Misses Safety Misses	me Obs. Wind (Dir/F) Sea State Forecast Bagged & Disposed Ashore Amount Today To Date Comments Amount Safety Meeting 4 Tool Box Talks A6 Near Misses rsonnel on site Of Vessel Crew 4 Client 1 Fuel Litres L.T.I.s Safety Incidents Of Vessel Crew 3 Total 8 Water Litres Safety Observations 9 we List - (Full Impes): Nick Bowley, Rosie Atkinson, Joel Kimber, Steve Dalton, Francis Farrow, Karlton Ward, Ken Neal, Giles Simmons ogress Comments - Imperior Client Picker Client Pick													
Ime Obs. Wind (Dir/F) Sea State Forecast Bagged & Disposed Ashore Amount Today To Date Comments Amount Today To Date Today Today To Date Today Today To Date Today Today Today To Date Today To	me Obs. Wind (Dir/F) Sea State Forecast Bagged & Disposed Ashore Amount Safety Meeting 4 Tool Box Talks 46 Near Misses Sof Survey Crew 4 Client 1 Fuel Litres L.T.I.s Safety Observations 9 we List - (Full Impes): Nick Bowley, Rosie Atkinson, Joel Kimber, Steve Dalton, Francis Farrow, Karlton Ward, Ken Neal, Giles Simmons Near 24 Hrs: Imments - Client P: Imments -													
Ime Obs. Wind (Dir/F) Sea State Forecast Bagged & Disposed Ashore Amount Today To Date Comments Amount Today To Date Today Today To Date Today Today To Date Today Today Today To Date Today To	me Obs. Wind (Dir/F) Sea State Forecast Bagged & Disposed Ashore Amount Safety Meeting 4 Tool Box Talks 46 Near Misses Sof Survey Crew 4 Client 1 Fuel Litres L.T.I.s Safety Observations 9 we List - (Full Impes): Nick Bowley, Rosie Atkinson, Joel Kimber, Steve Dalton, Francis Farrow, Karlton Ward, Ken Neal, Giles Simmons Near 24 Hrs: Imments - Client P: Imments -													
Ime Obs. Wind (Dir/F) Sea State Forecast Bagged & Disposed Ashore Amount Today To Date Comments Amount Safety Meeting 4 Tool Box Talks A6 Near Misses Vessel Fuel & Fresh Water Safety Incidents Pof Survey Crew 4 Client 1 Fuel Litres L.T.l.s Safety Observations 9 Torew List - (Full James): Nick Bowley, Rosie Atkinson, Joel Kimber, Steve Dalton, Francis Farrow, Karlton Ward, Ken Neal, Giles Simmons Nick Bowley, Rosie Atkinson, Joel Kimber, Steve Dalton, Francis Farrow, Karlton Ward, Ken Neal, Giles Simmons Today To Date Comments Safety Meeting 4 Tool Box Talks A6 Near Misses Safety Incidents Utires L.T.l.s Safety Observations 9 Safety Incidents Utires Safety Observations 9 Safety Meeting 4 Tool Box Talks A6 Near Misses Safety Incidents Utires Safety Observations 9 Safety Meeting 4 Tool Box Talks A6 Near Misses Safety Meeting 4 Tool Box Talks A6 Near Misses Safety Meeting 4 Tool Box Talks A6 Near Misses Safety Meeting 4 Tool Box Talks A6 Near Misses Safety Meeting 4 Tool Box Talks A6 Near Misses Safety Meeting 4 Tool Box Talks A6 Near Misses Safety Meeting 4 Tool Box Talks A6 Near Misses Safety Meeting 4 Tool Box Talks A6 Near Misses Safety Meeting 4 Tool Box Talks A6 Near Misses Safety Meeting 4 Tool Box Talks A6 Near Misses Safety Misses	me Obs. Wind (Dir/F) Sea State Forecast Bagged & Disposed Ashore Amount Today To Date Comments Amount Today To Date Comments													
Ime Obs. Wind (Dir/F) Sea State Forecast Bagged & Disposed Ashore Amount Today To Date Comments Amount Safety Meeting 4 Tool Box Talks A6 Near Misses Vessel Fuel & Fresh Water Safety Incidents Pof Survey Crew 4 Client 1 Fuel Litres L.T.l.s Safety Observations 9 Torew List - (Full James): Nick Bowley, Rosie Atkinson, Joel Kimber, Steve Dalton, Francis Farrow, Karlton Ward, Ken Neal, Giles Simmons Nick Bowley, Rosie Atkinson, Joel Kimber, Steve Dalton, Francis Farrow, Karlton Ward, Ken Neal, Giles Simmons Today To Date Comments Safety Meeting 4 Tool Box Talks A6 Near Misses Safety Incidents Utires L.T.l.s Safety Observations 9 Safety Incidents Utires Safety Observations 9 Safety Meeting 4 Tool Box Talks A6 Near Misses Safety Incidents Utires Safety Observations 9 Safety Meeting 4 Tool Box Talks A6 Near Misses Safety Meeting 4 Tool Box Talks A6 Near Misses Safety Meeting 4 Tool Box Talks A6 Near Misses Safety Meeting 4 Tool Box Talks A6 Near Misses Safety Meeting 4 Tool Box Talks A6 Near Misses Safety Meeting 4 Tool Box Talks A6 Near Misses Safety Meeting 4 Tool Box Talks A6 Near Misses Safety Meeting 4 Tool Box Talks A6 Near Misses Safety Meeting 4 Tool Box Talks A6 Near Misses Safety Meeting 4 Tool Box Talks A6 Near Misses Safety Misses	me Obs. Wind (Dir/F) Sea State Forecast Bagged & Disposed Ashore Amount Today To Date Comments Amount Today To Date Comments													-
Ime Obs. Wind (Dir/F) Sea State Forecast Bagged & Disposed Ashore Amount Today To Date Comments Amount Type Safety Meeting 4 Tool Box Talks A6 Near Misses Vessel Fuel & Fresh Water Safety Incidents Pof Survey Crew 4 Client 1 Fuel Litres L.T.l.s Incidents Pof Vessel Crew 3 Total 8 Water Litres Safety Observations 9 Torew List - (Full James): Nick Bowley, Rosie Atkinson, Joel Kimber, Steve Dalton, Francis Farrow, Karlton Ward, Ken Neal, Giles Simmons Nick Bowley, Rosie Atkinson, Joel Kimber, Steve Dalton, Francis Farrow, Karlton Ward, Ken Neal, Giles Simmons Today To Date Comments Safety Meeting 4 Tool Box Talks A6 Near Misses Safety Incidents Safety Incidents Safety Incidents Safety Meeting 4 Tool Box Talks A6 Near Misses Safety Incidents Safety Meeting 4 Tool Box Talks A6 Near Misses Safety Meeting 4 Tool B	me Obs. Wind (Dir/F) Sea State Forecast Bagged & Disposed Ashore Amount Today To Date Comments Amount Safety Meeting 4 Tool Box Talks 46 Near Misses rsonnel on site Of Vessel Crew 4 Client 1 Fuel Litres L.T.I.s Safety Incidents Of Vessel Crew 3 Total 8 Water Litres Safety Observations 9 we List - (Full Impes): Nick Bowley, Rosie Atkinson, Joel Kimber, Steve Dalton, Francis Farrow, Karlton Ward, Ken Neal, Giles Simmons ogress Comments - Imperior Client Process mments - Client Process mm													
Ime Obs. Wind (Dir/F) Sea State Forecast Bagged & Disposed Ashore Amount Today To Date Comments Amount Type Safety Meeting 4 Tool Box Talks A6 Near Misses Vessel Fuel & Fresh Water Safety Incidents Pof Survey Crew 4 Client 1 Fuel Litres L.T.l.s Incidents Pof Vessel Crew 3 Total 8 Water Litres Safety Observations 9 Torew List - (Full James): Nick Bowley, Rosie Atkinson, Joel Kimber, Steve Dalton, Francis Farrow, Karlton Ward, Ken Neal, Giles Simmons Nick Bowley, Rosie Atkinson, Joel Kimber, Steve Dalton, Francis Farrow, Karlton Ward, Ken Neal, Giles Simmons Today To Date Comments Safety Meeting 4 Tool Box Talks A6 Near Misses Safety Incidents Safety Incidents Safety Incidents Safety Meeting 4 Tool Box Talks A6 Near Misses Safety Incidents Safety Meeting 4 Tool Box Talks A6 Near Misses Safety Meeting 4 Tool B	me Obs. Wind (Dir/F) Sea State Forecast Bagged & Disposed Ashore Amount Today To Date Comments Amount Safety Meeting 4 Tool Box Talks 46 Near Misses rsonnel on site Of Vessel Crew 4 Client 1 Fuel Litres L.T.I.s Safety Incidents Of Vessel Crew 3 Total 8 Water Litres Safety Observations 9 we List - (Full Impes): Nick Bowley, Rosie Atkinson, Joel Kimber, Steve Dalton, Francis Farrow, Karlton Ward, Ken Neal, Giles Simmons ogress Comments - Imperior Client Process mments - Client Process mm													
Ime Obs. Wind (Dir/F) Sea State Forecast Bagged & Disposed Ashore Amount Today To Date Comments Amount Type Safety Meeting 4 Tool Box Talks A6 Near Misses Vessel Fuel & Fresh Water Safety Incidents Pof Survey Crew 4 Client 1 Fuel Litres L.T.l.s Incidents Pof Vessel Crew 3 Total 8 Water Litres Safety Observations 9 Torew List - (Full James): Nick Bowley, Rosie Atkinson, Joel Kimber, Steve Dalton, Francis Farrow, Karlton Ward, Ken Neal, Giles Simmons Nick Bowley, Rosie Atkinson, Joel Kimber, Steve Dalton, Francis Farrow, Karlton Ward, Ken Neal, Giles Simmons Today To Date Comments Safety Meeting 4 Tool Box Talks A6 Near Misses Safety Incidents Safety Incidents Safety Incidents Safety Meeting 4 Tool Box Talks A6 Near Misses Safety Incidents Safety Meeting 4 Tool Box Talks A6 Near Misses Safety Meeting 4 Tool B	me Obs. Wind (Dir/F) Sea State Forecast Bagged & Disposed Ashore Amount Today To Date Comments Amount Safety Meeting 4 Tool Box Talks 46 Near Misses rsonnel on site Of Vessel Crew 4 Client 1 Fuel Litres L.T.I.s Safety Incidents Of Vessel Crew 3 Total 8 Water Litres Safety Observations 9 we List - (Full Impes): Nick Bowley, Rosie Atkinson, Joel Kimber, Steve Dalton, Francis Farrow, Karlton Ward, Ken Neal, Giles Simmons ogress Comments - Imperior Client Process mments - Client Process mm													
Ime Obs. Wind (Dir/F) Sea State Forecast Bagged & Disposed Ashore Amount Today To Date Comments Amount Safety Meeting 4 Tool Box Talks A6 Near Misses Vessel Fuel & Fresh Water Safety Incidents Pof Survey Crew 4 Client 1 Fuel Litres L.T.l.s Safety Observations 9 Torew List - (Full James): Nick Bowley, Rosie Atkinson, Joel Kimber, Steve Dalton, Francis Farrow, Karlton Ward, Ken Neal, Giles Simmons Nick Bowley, Rosie Atkinson, Joel Kimber, Steve Dalton, Francis Farrow, Karlton Ward, Ken Neal, Giles Simmons Today To Date Comments Safety Meeting 4 Tool Box Talks A6 Near Misses Safety Incidents Utires L.T.l.s Safety Observations 9 Safety Incidents Utires Safety Observations 9 Safety Meeting 4 Tool Box Talks A6 Near Misses Safety Incidents Utires Safety Observations 9 Safety Meeting 4 Tool Box Talks A6 Near Misses Safety Meeting 4 Tool Box Talks A6 Near Misses Safety Meeting 4 Tool Box Talks A6 Near Misses Safety Meeting 4 Tool Box Talks A6 Near Misses Safety Meeting 4 Tool Box Talks A6 Near Misses Safety Meeting 4 Tool Box Talks A6 Near Misses Safety Meeting 4 Tool Box Talks A6 Near Misses Safety Meeting 4 Tool Box Talks A6 Near Misses Safety Meeting 4 Tool Box Talks A6 Near Misses Safety Meeting 4 Tool Box Talks A6 Near Misses Safety Misses	me Obs. Wind (Dir/F) Sea State Forecast Bagged & Disposed Ashore Amount Today To Date Comments Amount Safety Meeting 4 Tool Box Talks A6 Near Misses rsonnel on site Of Vessel Crew 4 Client 1 Fuel Litres L.T.I.s Safety Incidents Of Vessel Crew 3 Total 8 Water Litres Safety Observations 9 we List - (Full Impes): Nick Bowley, Rosie Atkinson, Joel Kimber, Steve Dalton, Francis Farrow, Karlton Ward, Ken Neal, Giles Simmons ogress Comments - Imperior Client Picker Client Pick													
Ime Obs. Wind (Dir/F) Sea State Forecast Bagged & Disposed Ashore Amount Today To Date Comments Amount Type Safety Meeting 4 Tool Box Talks A6 Near Misses Vessel Fuel & Fresh Water Safety Incidents Pof Survey Crew 4 Client 1 Fuel Litres L.T.l.s Incidents Pof Vessel Crew 3 Total 8 Water Litres Safety Observations 9 Torew List - (Full James): Nick Bowley, Rosie Atkinson, Joel Kimber, Steve Dalton, Francis Farrow, Karlton Ward, Ken Neal, Giles Simmons Nick Bowley, Rosie Atkinson, Joel Kimber, Steve Dalton, Francis Farrow, Karlton Ward, Ken Neal, Giles Simmons Today To Date Comments Safety Meeting 4 Tool Box Talks A6 Near Misses Safety Incidents Safety Incidents Safety Incidents Safety Meeting 4 Tool Box Talks A6 Near Misses Safety Incidents Safety Meeting 4 Tool Box Talks A6 Near Misses Safety Meeting 4 Tool B	me Obs. Wind (Dir/F) Sea State Forecast Bagged & Disposed Ashore Amount Today To Date Comments Amount Safety Meeting 4 Tool Box Talks 46 Near Misses rsonnel on site Of Vessel Crew 4 Client 1 Fuel Litres L.T.I.s Safety Incidents Of Vessel Crew 3 Total 8 Water Litres Safety Observations 9 we List - (Full Impes): Nick Bowley, Rosie Atkinson, Joel Kimber, Steve Dalton, Francis Farrow, Karlton Ward, Ken Neal, Giles Simmons ogress Comments - Imperior Client Process mments - Client Process mm													
Ime Obs. Wind (Dir/F) Sea State Forecast Bagged & Disposed Ashore Amount Today To Date Comments Amount Safety Meeting 4 Tool Box Talks A6 Near Misses Vessel Fuel & Fresh Water Safety Incidents Pof Survey Crew 4 Client 1 Fuel Litres L.T.l.s Safety Observations 9 Torew List - (Full James): Nick Bowley, Rosie Atkinson, Joel Kimber, Steve Dalton, Francis Farrow, Karlton Ward, Ken Neal, Giles Simmons Nick Bowley, Rosie Atkinson, Joel Kimber, Steve Dalton, Francis Farrow, Karlton Ward, Ken Neal, Giles Simmons Today To Date Comments Safety Meeting 4 Tool Box Talks A6 Near Misses Safety Incidents Utires L.T.l.s Safety Observations 9 Safety Incidents Utires Safety Observations 9 Safety Meeting 4 Tool Box Talks A6 Near Misses Safety Incidents Utires Safety Observations 9 Safety Meeting 4 Tool Box Talks A6 Near Misses Safety Meeting 4 Tool Box Talks A6 Near Misses Safety Meeting 4 Tool Box Talks A6 Near Misses Safety Meeting 4 Tool Box Talks A6 Near Misses Safety Meeting 4 Tool Box Talks A6 Near Misses Safety Meeting 4 Tool Box Talks A6 Near Misses Safety Meeting 4 Tool Box Talks A6 Near Misses Safety Meeting 4 Tool Box Talks A6 Near Misses Safety Meeting 4 Tool Box Talks A6 Near Misses Safety Meeting 4 Tool Box Talks A6 Near Misses Safety Misses	me Obs. Wind (Dir/F) Sea State Forecast Bagged & Disposed Ashore Amount Today To Date Comments Amount Safety Meeting 4 Tool Box Talks A6 Near Misses rsonnel on site Of Vessel Crew 4 Client 1 Fuel Litres L.T.I.s Safety Incidents Of Vessel Crew 3 Total 8 Water Litres Safety Observations 9 we List - (Full Impes): Nick Bowley, Rosie Atkinson, Joel Kimber, Steve Dalton, Francis Farrow, Karlton Ward, Ken Neal, Giles Simmons ogress Comments - Imperior Client Picker Client Pick													
Ime Obs. Wind (Dir/F) Sea State Forecast Bagged & Disposed Ashore Amount Today To Date Comments Amount Safety Meeting 4 Tool Box Talks A6 Near Misses Vessel Fuel & Fresh Water Safety Incidents Pof Survey Crew 4 Client 1 Fuel Litres L.T.l.s Safety Observations 9 Torew List - (Full James): Nick Bowley, Rosie Atkinson, Joel Kimber, Steve Dalton, Francis Farrow, Karlton Ward, Ken Neal, Giles Simmons Nick Bowley, Rosie Atkinson, Joel Kimber, Steve Dalton, Francis Farrow, Karlton Ward, Ken Neal, Giles Simmons Today To Date Comments Safety Meeting 4 Tool Box Talks A6 Near Misses Safety Incidents Utires L.T.l.s Safety Observations 9 Safety Incidents Utires Safety Observations 9 Safety Meeting 4 Tool Box Talks A6 Near Misses Safety Incidents Utires Safety Observations 9 Safety Meeting 4 Tool Box Talks A6 Near Misses Safety Meeting 4 Tool Box Talks A6 Near Misses Safety Meeting 4 Tool Box Talks A6 Near Misses Safety Meeting 4 Tool Box Talks A6 Near Misses Safety Meeting 4 Tool Box Talks A6 Near Misses Safety Meeting 4 Tool Box Talks A6 Near Misses Safety Meeting 4 Tool Box Talks A6 Near Misses Safety Meeting 4 Tool Box Talks A6 Near Misses Safety Meeting 4 Tool Box Talks A6 Near Misses Safety Meeting 4 Tool Box Talks A6 Near Misses Safety Misses	me Obs. Wind (Dir/F) Sea State Forecast Bagged & Disposed Ashore Amount Today To Date Comments Amount Safety Meeting 4 Tool Box Talks A6 Near Misses rsonnel on site Of Vessel Crew 4 Client 1 Fuel Litres L.T.I.s Safety Incidents Of Vessel Crew 3 Total 8 Water Litres Safety Observations 9 we List - (Full Impes): Nick Bowley, Rosie Atkinson, Joel Kimber, Steve Dalton, Francis Farrow, Karlton Ward, Ken Neal, Giles Simmons ogress Comments - Imperior Client Picker Client Pick													
Ime Obs. Wind (Dir/F) Sea State Forecast Bagged & Disposed Ashore Amount Today To Date Comments Amount Safety Meeting 4 Tool Box Talks A6 Near Misses Vessel Fuel & Fresh Water Safety Incidents Pof Survey Crew 4 Client 1 Fuel Litres L.T.l.s Safety Observations 9 Torew List - (Full James): Nick Bowley, Rosie Atkinson, Joel Kimber, Steve Dalton, Francis Farrow, Karlton Ward, Ken Neal, Giles Simmons Nick Bowley, Rosie Atkinson, Joel Kimber, Steve Dalton, Francis Farrow, Karlton Ward, Ken Neal, Giles Simmons Today To Date Comments Safety Meeting 4 Tool Box Talks A6 Near Misses Safety Incidents Utires L.T.l.s Safety Observations 9 Safety Incidents Utires Safety Observations 9 Safety Meeting 4 Tool Box Talks A6 Near Misses Safety Incidents Utires Safety Observations 9 Safety Meeting 4 Tool Box Talks A6 Near Misses Safety Meeting 4 Tool Box Talks A6 Near Misses Safety Meeting 4 Tool Box Talks A6 Near Misses Safety Meeting 4 Tool Box Talks A6 Near Misses Safety Meeting 4 Tool Box Talks A6 Near Misses Safety Meeting 4 Tool Box Talks A6 Near Misses Safety Meeting 4 Tool Box Talks A6 Near Misses Safety Meeting 4 Tool Box Talks A6 Near Misses Safety Meeting 4 Tool Box Talks A6 Near Misses Safety Meeting 4 Tool Box Talks A6 Near Misses Safety Misses	me Obs. Wind (Dir/F) Sea State Forecast Bagged & Disposed Ashore Amount Today To Date Comments Amount Safety Meeting 4 Tool Box Talks A6 Near Misses rsonnel on site Of Vessel Crew 4 Client 1 Fuel Litres L.T.I.s Safety Incidents Of Vessel Crew 3 Total 8 Water Litres Safety Observations 9 we List - (Full Impes): Nick Bowley, Rosie Atkinson, Joel Kimber, Steve Dalton, Francis Farrow, Karlton Ward, Ken Neal, Giles Simmons ogress Comments - Imperior Client Picker Client Pick	Weather						Environme	ent		HSE			
Amount Today To Date Comments Type Safety Meeting 4 4 4 4 4 4 4 4 4	Amount Today To Date Comments Type Safety Meeting 4 Tool Box Talks A6 Near Misses Safety Incidents Tod Survey Crew 4 Client 1 Fuel Litres Safety Incidents Tod Vessel Crew 3 Total 8 Water Litres Safety Observations 9 Wew List - (Full Immes): Nick Bowley, Rosie Atkinson, Joel Kimber, Steve Dalton, Francis Farrow, Karlton Ward, Ken Neal, Giles Simmons Amount Today To Date Comments Today To Date Comments Asset y Meeting 4 Tool Box Talks A6 Near Misses Safety Incidents Litres Safety Incidents Litres Safety Observations 9 Water Litres Safety Observations 9 Water Safety Observations 9 Water Safety Observations 9	Time	Ob	s. Wind (Dir/F)	Sea State	Forecast				hore				
Safety Meeting 4 Tool Box Talks 46 Near Misses Personnel on site P	Type Safety Meeting 4 Tool Box Talks 46 Near Misses Near Mi											Today	To Date	Comments
Gale Wrn. Near Misses Near	Gale Wrn. Near Misses Ne					Ī					Safety Meeting		_	
Vessel Fuel & Fresh Water Safety Incidents 1º of Survey Crew 4 Client 1 Fuel Litres LT.I.s Litres LT.I.s 1º of Vessel Crew 3 Total 8 Water Litres Safety Observations 9 Strew List - (Full Hames): Nick Bowley, Rosie Atkinson, Joel Kimber, Steve Dalton, Francis Farrow, Karlton Ward, Ken Neal, Giles Simmons Progress Comments - Verogress C	Vessel Fuel & Fresh Water Safety Incidents of Survey Crew 4 Client 1 Fuel Litres L.T.I.s of Vessel Crew 3 Total 8 Water Litres Safety Observations 9 ew List - (Full Incidents Safety Observations Safety O							Туре			Tool Box Talks		46	
19 of Survey Crew 19 of Survey Crew 19 of Vessel Crew 10 of Vessel Crew 10 of Vessel Crew 10 of Vessel Crew 11 Fuel Litres L.T.I.s 12 of Vessel Crew 13 Total 18 Water Litres Safety Observations 19 Of Vessel Crew Litres Safety Observations 10 Of V	of Survey Crew 4 Client 1 Fuel Litres L.T.I.s Safety Observations 9 www.List - (Full Immes): Nick Bowley, Rosie Atkinson, Joel Kimber, Steve Dalton, Francis Farrow, Karlton Ward, Ken Neal, Giles Simmons ogress Comments - Imments - Imments - Imments - Imments - Imments - Imments - Client Imments - Immen					Gale Wrn.								
Professel Crew 3 Total 8 Water Litres Safety Observations 9 Professel Crew List - (Full James): Nick Bowley, Rosie Atkinson, Joel Kimber, Steve Dalton, Francis Farrow, Karlton Ward, Ken Neal, Giles Simmons Progress Comments - Jan Next 24 Hrs: Comments - Contractor Rep: Comments - Client James - Client - Client James - Client - Client James - Client	we List - (Full Immes): Nick Bowley, Rosie Atkinson, Joel Kimber, Steve Dalton, Francis Farrow, Karlton Ward, Ken Neal, Giles Simmons Degress Comments - Imments - Imments - Imments - Client Pp: Getects - Vessel &								el & Fresh W					
Crew List - (Full lames): Nick Bowley, Rosie Atkinson, Joel Kimber, Steve Dalton, Francis Farrow, Karlton Ward, Ken Neal, Giles Simmons Progress Comments - Plan Next 24 Hrs: Comments - Contractor Rep: Comments - Client lep: Defects - Vessel &	ew List - (Full Immes): Nick Bowley, Rosie Atkinson, Joel Kimber, Steve Dalton, Francis Farrow, Karlton Ward, Ken Neal, Giles Simmons ogress Comments - an Next 24 Hrs: mments - untractor Rep: mments - Client p: offects - Vessel &													
Nick Bowley, Rosie Atkinson, Joel Kimber, Steve Dalton, Francis Farrow, Karlton Ward, Ken Neal, Giles Simmons Progress Comments - Valan Next 24 Hrs: Comments - Comments - Comments - Client Rep: Defects - Vessel &	nmes): Nick Bowley, Rosie Atkinson, Joel Kimber, Steve Dalton, Francis Farrow, Karlton Ward, Ken Neal, Giles Simmons orgress Comments - an Next 24 Hrs: mments - intractor Rep: mments - Client p: effects - Vessel &	Nº of Vesse	el Crew		3	Total	8	Water		Litres	Safety Observations		9	
Nick Bowley, Rosie Atkinson, Joel Kimber, Steve Dalton, Francis Farrow, Karlton Ward, Ken Neal, Giles Simmons Progress Comments - Valan Next 24 Hrs: Comments - Comments - Comments - Client Rep: Defects - Vessel &	Nick Bowley, Rosie Atkinson, Joel Kimber, Steve Dalton, Francis Farrow, Karlton Ward, Ken Neal, Giles Simmons orgress Comments - an Next 24 Hrs: mments - intractor Rep: mments - Client p: effects - Vessel &	Crew List -	(Full											
Plan Next 24 Hrs: Comments - Contractor Rep: Comments - Client Rep: Rep: Rep: Rep: Rep: Rep: Rep: Rep:	in Next 24 Hrs: imments - intractor Rep: imments - Client ip: interactor Seps - imments - Vessel &	Names):		Nick Bowley, Rosie Atl	kinson, Joel	Kimber, Stev	ve Dalton, F	rancis Farro	ow, Karlton	Nard, Ken	Neal, Giles Simmons			
Plan Next 24 Hrs: Comments - Contractor Rep: Comments - Client Rep: Rep: Rep: Rep: Rep: Rep: Rep: Rep:	in Next 24 Hrs: imments - intractor Rep: imments - Client ip: interactor Seps - imments - Vessel &													
Comments - Contractor Rep: Comments - Client Rep: Rep: Rep: Rep: Rep: Rep: Rep: Rep:	mments - intractor Rep: imments - Client ip: fects - Vessel &													
Contractor Rep: Comments - Client Rep: Defects - Vessel &	ntractor Rep: mments - Client p: effects - Vessel &													
Comments - Client dep: Defects - Vessel &	mments - Client p: efects - Vessel &													
tep: Defects - Vessel &	p: efects - Vessel &													
Defects - Vessel &	fects - Vessel &		- Client											
			occol &											
		-qaipment												

Clients Rep .

Date





Vessel	CH01 // Chartwell	Date	02-Jul-2015
Contractor		Report Nº	25
Client	XOD001 // Xodus Subsea		

Progress (UTC 00:00 -	Progress (UTC 00:00 - 24:00)								
		Unit of	Total Units	Total Units	Total Units	%			
Acquisition Code	Site/Area Name/Description	Measure	to Complete	Complete Today	Completed To Date	Complete			
WORK	Acquisition	KM LINES	448		413.49	92.30			
WORK-01	Additional Data Acquisition	KM LINES	0		0	0.00			

Summary of Time						
			Previous	To	day	Total
Status	Code Description		hh:mm	Hours	Mins	hh:mm
BK-EQUIP	Breakdown - Survey/IT		00:15			00:15
BK-VESSEL	Breakdown - Vessel		36:30			36:30
DEMOB	De-Mobilisation De-Mobilisation		05:48	24	0	29:48
DISPUTE	Disputed Time					00:00
MOB	Mobilisation		83:37			83:37
ST-CLIENT	Stand Down - Client					00:00
ST-HYDRO	Stand Down - Hydromap		22:00			22:00
TRANSIT	Transit		09:00			09:00
WORK	Acquisition		178:54			178:54
WORK-01	Additional Data Acquisition		03:33			03:33
WOW	Waiting on weather					00:00
WOW-01	Waiting on Weather - Additional work					00:00
WOW-PORT	Waiting on Weather - PORT		236:22			236:22
WOW-SEA	Waiting on Weather - Sea					00:00
•	•	Totals	576:00	24	0	600:00
		DPR Checksum	Op Hrs	24	Days	25.00

Comments -	
Contractor Rep:	16 grab locations remaining
Comments - Client	
Rep:	
Signatures:	Contractors Rep





Vessel	EA01 // Eagle	Date	02-Jul-2015
Contractor		Report Nº	1
Client	XOD001 // Xodus Subsea		

TIMES	(UTC)	Code	Diary of Operations
From	То	Coue	Dialy of Operations
08:30	10:30	MOB	Project paperwork and loading equipment at Brombrough Offices
10:30	12:30	MOB	Travel to Holyhead Marina
12:30	19:00	BK-VESSEL	Vessel Checks and fault finding from intermittet engin faults. Rectified
19:00	20:30	MOB	continue Mobilising vessel for survey operations

Weather			Environment		HSE						
Obs	s. Wind (Dir/F)	Sea State	Forecast		Bagged & D	Bagged & Disposed Ashore					
					Amount	Amount			Today	To Date	Comments
								Safety Meeting			
					Туре			Tool Box Talks			
			Gale Wrn.	ale Wrn.				Near Misses			
n site					Vessel Fuel & Fresh Water		Safety Incidents				
Nº of Survey Crew 2 Client 0			Fuel		Litres	L.T.I.s					
Nº of Vessel Crew 2 Total		Total	4	Water		Litres	Safety Observations				
,	ı site Crew	n site Crew	n site Crew 2	Gale Wrn. I site Crew 2 Client	Gale Wrn. Gale Wrn. Crew 2 Client 0	Obs. Wind (Dir/F) Sea State Forecast Bagged & E Amount Type Gale Wrn. Vessel Fue Crew 2 Client 0 Fuel	Obs. Wind (Dir/F) Sea State Forecast Bagged & Disposed Ash Amount Amount Type Gale Wrn. Vessel Fuel & Fresh W. Crew 2 Client 0 Fuel	Obs. Wind (Dir/F) Sea State Forecast Bagged & Disposed Ashore Amount Type Gale Wrn. Type 1 site Vessel Fuel & Fresh Water Crew 2 Client 0 Fuel Litres	Obs. Wind (Dir/F) Sea State Forecast Bagged & Disposed Ashore Amount Amount Safety Meeting Type Tool Box Talks Near Misses Near Misses I site Vessel Fuel & Fresh Water Safety Incidents Crew 2 Client 0 Fuel Litres L.T.I.s	Obs. Wind (Dir/F) Sea State Forecast Bagged & Disposed Ashore Today Amount Safety Meeting Tool Box Talks Type Tool Box Talks Near Misses I site Vessel Fuel & Fresh Water Safety Incidents Crew 2 Client 0 Fuel Litres L.T.I.s	Obs. Wind (Dir/F) Sea State Forecast Bagged & Disposed Ashore Today To Date Amount Tope Safety Meeting Tool Box Talks Near Misses Tool Box Talks Near Misses Near Misses I site Vessel Fuel & Fresh Water Safety Incidents Safety Incidents Crew 2 Client 0 Fuel Litres L.T.I.s

Nº of vessel Crew		2 1	otai	4 water	LIT	res	Safety Observations			
Crew List - (Full Names):	Tony Barcley (Skipper)	, Josh Erret (S	urveyor), D	Pavid Rider(Geo/Party	Chief), Richard	Thrlow (S	kipper)			
Progress Comments - Plan Next 24 Hrs:	Continue Mobilisation	of Survey equ	ipment.							
Comments - Contractor Rep:	Vessel propolsion system	em began the	day with ir	ntermittend faults which	h have been re	ectified. T	his has limited progre	ss of the mot	ilsation.	
Comments - Client Rep:										
Defects - Vessel & Equipment:	Bucket drive hydralics	is likely to hav	e an air le	ak which can be rectifi	ed by keeping t	he hydra	lc oil levels high.			
Signatures:	Contractors Rep	M		Clients	Rep			Date	03/07/2015	





Vessel	EA01 // Eagle	Date	02-Jul-2015
Contractor		Report №	1
Client	XOD001 // Xodus Subsea		<u> </u>

Progress (UTC 00:00 - 24:00)							
		Unit of	Total Units	Total Units	Total Units	%	
Acquisition Code	Site/Area Name/Description	Measure	to Complete	Complete Today	Completed To Date	Complete	
WORK	Acquisition		0		0	0.00	

Summary of Time						
						Total
Status	Code Description		hh:mm	Hours	Mins	hh:mm
BK-EQUIP	Breakdown - Survey/IT					00:00
BK-VESSEL	Breakdown - Vessel			6	30	06:30
DEMOB	De-Mobilisation De-Mobilisation					00:00
DISPUTE	Disputed Time					00:00
MOB	Mobilisation		5	30	05:30	
ST-CLIENT	Stand Down - Client					00:00
ST-HYDRO	Stand Down - Hydromap					00:00
TRANSIT	Transit					00:00
WORK	Acquisition					00:00
WOW	Waiting on weather					00:00
WOW-PORT	Waiting on Weather - PORT					00:00
WOW-SEA	Waiting on Weather - Sea					00:00
		Totals	00:00	12	0	12:00
		DPR Checksum	Op Hrs	12	Days	1.00

Comments - Contractor Rep:			
Contractor Rep:			
Comments - Client			
Rep:			
Signatures:	Contractors Rep	Clients Rep	Date





Vessel	EA01 // Eagle	Date	03-Jul-2015
Contractor		Report Nº	2
Client	XOD001 // Xodus Subsea		

TIMES	(UTC)	Code	Diary of Operations					
From	То	Code	Dialy of Operations					
08:00	20:00	MOB	Continue Mobilisation of Survey Equipment					

Weather	Weather			Environment			HSE					
Time	Ob	s. Wind (Dir/F)	Sea State	Forecast		Bagged & Disposed Ashore						
						Amount				Today	To Date	Comments
									Safety Meeting			
						Туре			Tool Box Talks			
				Gale Wrn.					Near Misses			
Personnel	Personnel on site			Vessel Fuel & Fresh Water		Safety Incidents						
Nº of Surv	ey Crew		1	Client	1	Fuel		Litres	L.T.I.s			
Nº of Vess	el Crew		2	Total	4	Water		Litres	Safety Observations			

Crew List - (Full	
Names):	Josh Erret (Surveyor), David Rider(Geo/Party Chief), Richard Thrlow (Skipper), Manuela Secomandi (Client Rep)
Progress Comments -	
Plan Next 24 Hrs:	Continue last few remaing items in Mobilisation and heading calibration. Hope to begin survey operations in the afternoon.
Comments -	
Contractor Rep:	
Comments - Client	
Rep:	
Defects - Vessel &	
Equipment:	
Signatures:	03/07/2015 Contractors Rep





Vessel	EA01 // Eagle	Date	03-Jul-2015
Contractor		Report №	2
Client	XOD001 // Xodus Subsea		

Progress (UTC 00:00 - 24:00)							
		Unit of	Total Units	Total Units	Total Units	%	
Acquisition Code	Site/Area Name/Description	Measure	to Complete	Complete Today	Completed To Date	Complete	
WORK	Acquisition		0		0	0.00	

Summary of Time						
			Previous	To	day	Total
Status	Code Description		hh:mm	Hours	Mins	hh:mm
BK-EQUIP	Breakdown - Survey/IT					00:00
BK-VESSEL	Breakdown - Vessel		06:30			06:30
DEMOB	De-Mobilisation					00:00
DISPUTE	Disputed Time					00:00
MOB	Mobilisation		05:30	12	0	17:30
ST-CLIENT	Stand Down - Client					00:00
ST-HYDRO	Stand Down - Hydromap					00:00
TRANSIT	Transit					00:00
WORK	Acquisition					00:00
WOW	Waiting on weather					00:00
WOW-PORT	Waiting on Weather - PORT					00:00
WOW-SEA	Waiting on Weather - Sea					00:00
•	•	Totals	12:00	12	0	24:00
		DPR Checksum	Op Hrs	12	Days	2.00

Comments -			
Contractor Rep:			
Comments - Client			
Rep:			
Signatures:	Contractors Don	Cliente Den	Data
	Contractors Rep	Clients Rep	Date





Vessel	EA01 // Eagle	Date	04-Jul-2015
Contractor		Report Nº	3
Client	XOD001 // Xodus Subsea		

TIMES	(UTC)	Code	Diary of Operations
From	То	Code	Dialy of Operations
07:30	08:00	MOB	Travel to Beach to inspect Site from Shore at mid Tide
08:00	11:30	MOB	Onboard complete Vessel tests and continue Mobilising for survey operations
11:30	13:40	MOB	Begin calibrating and verification checks
13:40	19:30	wow	Transit to end of breakwater to asses weather is not suitible for survey operations

Weather			Environment HSE									
Time	0	bs. Wind (Dir/F)	Sea State	Forecast		Bagged & I	Disposed As	hore				
13:40	SSW	6-7	Slight	5-6 SSW		Amount	6Kg			Today	To Date	Comments
							General wa	iste	Safety Meeting			
						Туре			Tool Box Talks			
				Gale Wrn.					Near Misses			
Personnel on site V		Vessel Fue	l & Fresh W	ater	Safety Incidents							
Nº of Surv	ey Crew		1	Client	1	Fuel		Litres	L.T.I.s			
Nº of Vess	el Crew		2	Total	4	Water		Litres	Safety Observations			

Crew List - (Full					
Names):	Josh Erratt (Surveyor), David Rider(Geo/Party Chief), Richard Thurlow (Skipper), Manuela Secomandi (Client Rep)				
Progress Comments -					
Plan Next 24 Hrs:	Beging Survey operations using the high water to get as much overlap as possible with land data				
Comments -					
Contractor Rep:					
Comments - Client					
Rep:					
Defects - Vessel &					
Equipment:					
Signatures:	03/07/2015 Contractors Rep				





Vessel	EA01 // Eagle	Date	04-Jul-2015
Contractor		Report Nº	3
Client	XOD001 // Xodus Subsea		

Progress (UTC 00:00 - 24:00)						
		Unit of	Total Units	Total Units	Total Units	%
Acquisition Code	Site/Area Name/Description	Measure	to Complete	Complete Today	Completed To Date	Complete
WORK	Acquisition		0		0	0.00

Summary of Time						
			Previous	To	day	Total
Status	Code Description		hh:mm	Hours	Mins	hh:mm
BK-EQUIP	Breakdown - Survey/IT					00:00
BK-VESSEL	Breakdown - Vessel		06:30			06:30
DEMOB	De-Mobilisation					00:00
DISPUTE	Disputed Time					00:00
MOB	Mobilisation		17:30	6	10	23:40
ST-CLIENT	Stand Down - Client					00:00
ST-HYDRO	Stand Down - Hydromap					00:00
TRANSIT	Transit					00:00
WORK	Acquisition					00:00
WOW	Waiting on weather			5	50	05:50
WOW-PORT	Waiting on Weather - PORT					00:00
WOW-SEA	Waiting on Weather - Sea					00:00
•	•	Totals	24:00	12	0	36:00
		DPR Checksum	Op Hrs	12	Days	3.00

Comments -			
Contractor Rep:			
Comments - Client			
Rep:			
Signatures:	Contractors Don	Cliente Den	Data
	Contractors Rep	Clients Rep	Date







Vessel	EA01 // Eagle	Date	05-Jul-2015
Contractor		Report Nº	4
Client	XOD001 // Xodus Subsea		

TIMES	(UTC)	Code	Diary of Operations		
From	То	Code	Dially di Operations		
08:00	08:15	WORK	a-board vessel checks and set up for survey operations		
08:15	08:30	TRANSIT	ANSIT Transit to site and recce the site		
08:30	09:00	WORK	Deploy SSS and Magnetometer		
09:00	13:15	WORK	Begin survey operations on the site		
13:15	13:25	WORK	Recover gear and asses data for coverage and Grab/camera locations		
13:25	14:21	WORK	Commence grab operations, 1 successful grab at GS1. Three attempts made at each location		
14:21	20:00	WORK	Transit back to Holyhead Marina to begin data assessment and demobilisation		

Weather				Environment		HSE						
Time	Ob	s. Wind (Dir/F)	Sea State	Forecast		Bagged & Disposed Ashore						
12:00	SSW	4-5	Slight	4-5 SSW		Amount	Amount 2Kg			Today	To Date	Comments
							General waste		Safety Meeting			Survey Crew showed
						Туре			Tool Box Talks	3	3	good communication
				Gale Wrn.					Near Misses			during shallow water
Personnel on site			Vessel Fue	l & Fresh W	ater	Safety Incidents			operations.			
№ of Survey Crew 1 Client			Client	1	Fuel		Litres	L.T.I.s				
Nº of Vessel Crew			2	Total	4	Water		Litres	Safety Observations	1	1	

Crew List - (Full									
Names):	Josh Erratt (Surveyor), David Rider(Geo/Party Chief), Richard Thurlow (Skipper), Manuela Secomandi (Client Rep)								
Progress Comments -									
Plan Next 24 Hrs:	Demobilise and data drop back to the office.								
Comments - Contractor Rep:	Completion of all areas of the site accomplishing overlap with both chartwell datasets and land environmental datasets.								
Comments - Client Rep:									
Defects - Vessel &									
Equipment:									
Signatures:	03/07/2015 Contractors Rep								





Vessel	EA01 // Eagle	Date	05-Jul-2015
Contractor		Report Nº	4
Client	XOD001 // Xodus Subsea		

Progress (UTC 00:00 - 24:00)							
		Unit of	Total Units	Total Units	Total Units	%	
Acquisition Code	Site/Area Name/Description	Measure	to Complete	Complete Today	Completed To Date	Complete	
WORK	Acquisition		0		0	0.00	

Summary of Time							
					Today		Total
Status	Code Description			hh:mm	Hours	Mins	hh:mm
BK-EQUIP	Breakdown - Survey/IT				00:00		
BK-VESSEL	Breakdown - Vessel						06:30
DEMOB	MOB De-Mobilisation						00:00
DISPUTE	Disputed Time						00:00
MOB	Mobilisation			23:40			23:40
ST-CLIENT	Stand Down - Client						00:00
ST-HYDRO	Stand Down - Hydromap						00:00
TRANSIT	Transit				0	15	00:15
WORK	Acquisition				11	45	11:45
WOW	Waiting on weather			05:49			05:49
WOW-PORT	Waiting on Weather - PORT						00:00
WOW-SEA	Waiting on Weather - Sea						00:00
			Totals	36:00	12	0	48:00
			DPR Checksum	Op Hrs	12	Days	4.00

Comments -			
Comments - Contractor Rep:			
Comments - Client			
Rep:			
Signatures:	Contractors Rep	Clients Rep	Date



Appendix 3

Technical Specifications

The specification sheets for the equipment listed can be viewed at the following address:

http://www.bibbyhydromap.co.uk/spec-sheets/